### **Conservation Futures 2021** Yacolt Community Park







Sponsor:	Town of Yacolt	
Acres:	20	
Waterfront:	NA	
Estimated Cost:		\$275,000
CF Request:		\$255,000
Partner Share:		\$20,000
Grant Potential:		NA

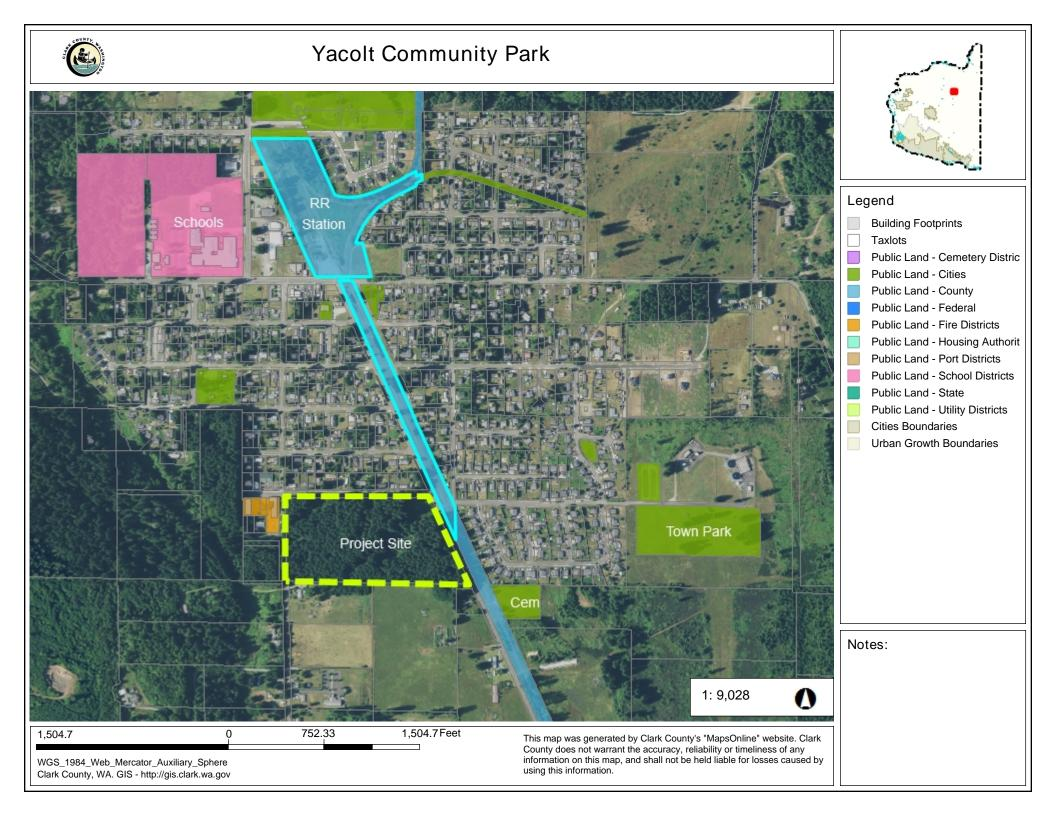
### **Key Features:**

- Establish a community park to provide a location for community events and multiple recreation experiences for residents and visitors
- Helps to integrate the larger vision for the community and support economic development
- Key location along the Chelatchie Prairie Rail-With-Trail, Clark County Scenic Highway Loop, across the street from cemetery and near railroad station. Provides trailhead opportunities.
- Supports a variety of county and regional plans, including the Town of Yacolt Growth Management Plan, Clark County Community Framework Plan, Conservation Areas Acquisition Plan, County Comprehensive Parks and Recreation Plan, Regional Trails and Bikeway Systems Plan, Chelatchie Prairie Rail with Trail Corridor Study.



Project Description Clark County, Washington January, 2021







### **Conservation Futures Project Application / Summary FUNDING CYCLE 2021**

#### **SUBMITTAL DATE: 12/29/2020**

**PROJECT NAME:** Yacolt Community Park

#### SPONSOR INFORMATION

Organization Name: Town of Yacolt

Agency Address: 202 W. Cushman Street, Yacolt, WA, 98675

Agency Jurisdiction: Town of Yacolt

Contact Name: Tom Esteb, Public Works Director

Contact Phone: 360 686-3922

Contact E-Mail Address: PWD@townofyacolt.com

#### **PROJECT LOCATION**

Property Address(es): No site address Tax Identification Number(s): 64522000 Major Street / Intersection Nearest Property Access Point: S. Railroad Avenue and W. Hoag Street Property Description (type of land use): Property is undeveloped forest land currently undergoing timber harvest

Section: 2 Township: 4N Range: 3EWM

#### **EXISTING CONDITIONS**

Number of Parcels: one Addition: NA Total Project Acres: 20 Zoning Classification(s): R 1-12.5 single family residential Existing Structures/Facilities (No. / Type): NA Current use: Forest 🔀 Watershed Name: East Fork Lewis River Waterfront Access and type: NA Body of Water: NA Shoreline (lineal ft.): NA Historical / Cultural Features: NA **Owner Tidelands/Shorelands: NA** Active Agriculture; | | Currently leased for agriculture Threatened / Endangered species present: Unknown



Utilities on property (list all known): CPU Water, Electricity, Battle Ground School District, Fire District 13. Waste Connections garbage pick-up

Potable water available on site: Well; Water Service; Is there a water right?NA **SITE DESCRIPTION** (Discuss physical characteristics of proposed acquisition): Flat with mature Douglas Fir forest currently undergoing harvest. Wetlands/hydric soils, flood fringe in northwest corner of property.

**PROPOSED DEVELOPMENT IMPROVEMENTS:** Project is acquisition only. Once acquired, Town of Yacolt will determine the mix of uses and improvements to the property.

**PROPOSED USES ON SITE:** Community park. May include uses such as bandstand/amphitheater, playground, wading pool, dry camping, parking and trailhead.

#### **PROJECT PARTNERS:**

For purchase, list names: Town of Yacolt, Clark County For use of site, list names: Town of Yacolt, Recreation and Conservation Office grants, private donations.

### TYPE OF INTEREST:

Warranty Deed:Yes Easement:No

Other (please describe): Utility easements may be needed along road frontage

Project requires relocation of residents: Yes Xo

### PROJECT COST:

Estimated Total Cost: \$275,000

Estimate Based on: Assessed valuation

Will other agencies/groups contribute to project?  $\boxtimes$  Yes  $\square$  No

Name of Contributor: Town of Yacolt

Amount of Contribution: \$20,000

Total Estimated Request from Conservation Futures: \$255,000

Attach separate sheet with all anticipated:

- □ Revenues for project, including donations, in-kind services, grants, partnerships, and other contributions
- Expenses for project, including permits, fees, staff time,

PROJECT MAINTENANCE PLAN (brief summary of maintenance approach): Site will be maintained and improved by the Town of Yacolt.



A UNIQUE OPPORTUNITY TO ENHANCE THE QUALITY OF LIFE IN NORTH CLARK COUNTY

# YACOLT COMMUNITY PARK



### ABOUT THE PROPERTY

- 20 acres
- Already within the Yacolt Town limits
- Prime location along Railroad Avenue
- Directly across from the Town's Cemetery
- Property will provide multiple uses and advantages to citizens as well as visitors



### **Regular Market Location**



Amphitheater for Movie Nights/Concerts/Festivals



ķ

**A** 

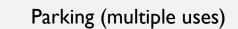
Natural Element Playground

Mading Pool

KEY FEATURES FOR THE COMMUNITY

▲ Dry Camping

Future Trail Access



### **KEY FEATURE INSPIRATION**

• Amphitheater



• Wading Pool



### **KEY FEATURE INSPIRATION**

Natural Playground



• A great way to incorporate Yacolt's History of logging.





### **KEY FEATURE INSPIRATION**



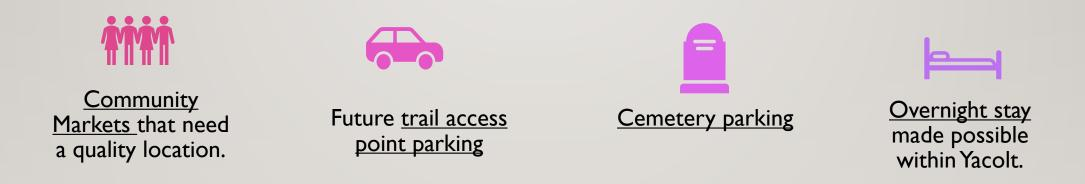
- Dry Camping Location
- Fire Pit & Picnic Table
- Great for Day Use
- Provide overnight stay within town limits

## KEY FEATURE

- Shipping Containers with False Fronts
- Western Theme
- Used for covered location for Saturday market vendors



### WHY IS IT IMPORTANT?



- The ability for the community to gather in one location safely for large events
- Build upon the history of the area.
- Provide <u>economic growth</u> where is it greatly needed!

### PART OF THE PLAN

### Supports:

Town of Yacolt Comprehensive Growth Management Plan

Clark County Community
Framework Plan

Chelatchie Prairie Rail with Trail Corridor Study





### A UNIQUE OPPORTUNITY

- Larger vision to connect the town
- Location for community events
- On the main road
- Along the Scenic Route
- Near the Train Station
- Economic development
- Established market location
- Future potential to relieve the dangerous parking congestion near Yacolt Creek Falls and Moulton Falls.