



Transportation System Plan Overview

Brett Setterfield

Associate Transportation Planner Community Development Department January 24, 2024



Agenda

- Transportation System
 Plan Process
- Plan Overview
- Adoption



What is a TSP? What are the core values?







Climate

Our transportation system helps to reduce our impact on the climate and our natural environment.

Equity

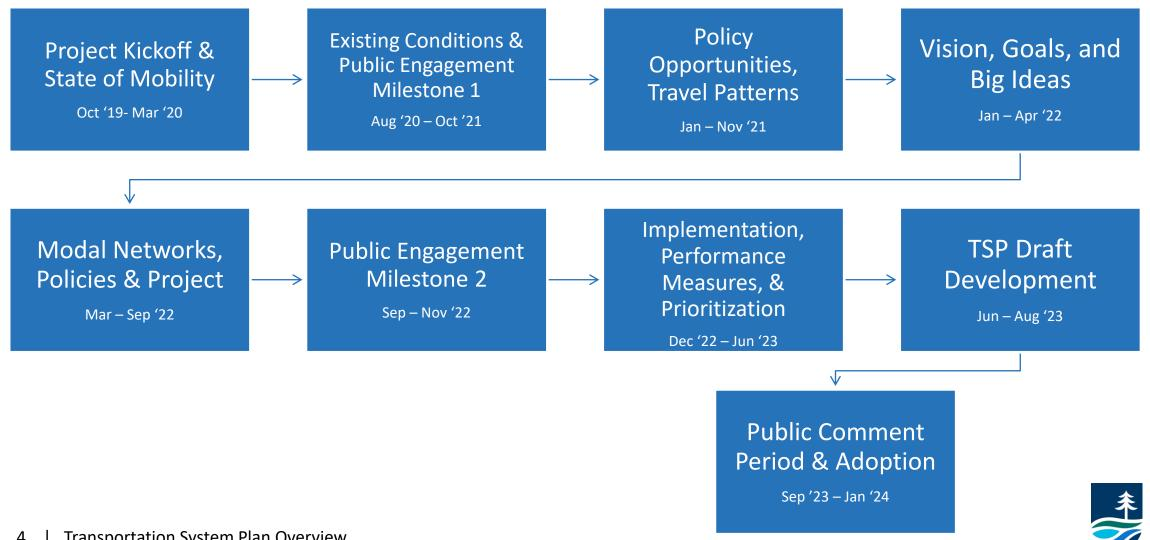
Transportation in Vancouver supports the needs of all and investment counteracts historic and current inequities.

Safety

Our transportation system keeps people safe when the walk, roll, bicycle, take transit, or drive.



TSP Project Development Timeline





- 1. City on the Move
- 2. By Vancouver, for Vancouver
- 3. Vancouver Moves Vision
- 4. Big Ideas

- 5. TSP Networks
- 6. Capitol Projects
- 7. Implementation
- 8. Moving Forward



1. City on the Move

- City Values & stats
- Key outcomes of the TSP
- Key Stakeholders
- Modal definitions
- Process Overview







2. By Vancouver, for Vancouver

 Overview of outreach conducted, community priorities and values





Mobility

Mondays



- Vancouver
 CONNECTS
- Vancouver
 MESSENGER
- Office of Neighborhoods



MATERIALS

- Mobility
 Snapshot
- FAQ Fact
 Sheet
- Vancouver
 Moves website
- Be Heard Vancouver



VIDEOS

- TSP Welcome Video
- Transportation stories videos




DIRECT

- Phone
- Email
- Tabling and events
- Community roundtables

3. Vancouver Moves Vision

- Values wheel was used during outreach to identify highest community priorities for the transportation system.
- These were used to shape the Plan goals.



4. Big Ideas

	K			G ₂ Q ₂		4
	Safety	Equity	Climate	Transportation Choice	Regional Connectivity	Maintaining Our Assets
Support Thriving Neighborhoods	••••		••••	••••	••••	••••
Create Complete Corridors	••••	••••	••••	••••	••••	••••
Connect People to Transit		••••	••••	••••	••••	••••
Build Low- Stress Networks	••••	••••	••••	••••	••••	••••
Make Growth a Benefit for All	••••	••••	••••	••••	•••••	••••
Embrace the Future	•	••••	•••••	••••	•	••••

4. Big Ideas Cont.

- Polices and programs table operationalize the Big Ideas
- Policies guide transportation investment, project design and how success is measured
- Programs bring investment and support to policies

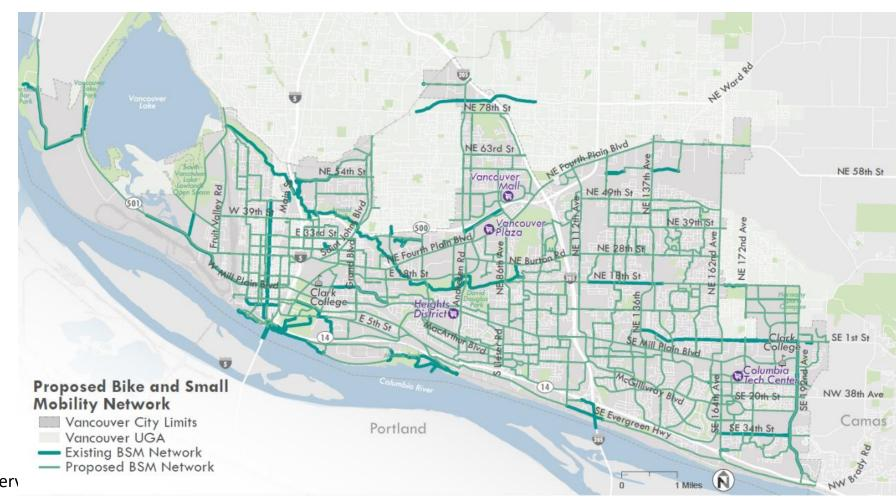




5. TSP Networks

Creating networks for all types of transportation modes provides a policy framework and roadmap for capital investment

- Network maps include city-wide at-a-glance
- Modal network by city zone (5 zones)
- Modal 'overlay'
 maps by zone
 showing where
 primary modal
 networks overlap



6. Capital Projects

Where should we invest? What should be our top priority?



When should we invest?

Criteria	Later	Sooner
Is there an upcoming pavement project?	No	Yes
Is there an upcoming agency partner project?	No	Yes
Does the project fill a small, critical gap in the walking or BSM networks?	No	Yes
Will the project have to go through environmental review?	Yes	No
Will the project have right-of-way impacts?	Yes	No







7. Implementation

- Funding and resource needs & opportunities
- Performance measures and metrics
- Near-term priorities










Complete Corridors

Program








Vision Zero



Safe Routes to School






- Innovation and trends
- Minor TSP updates will be made post-Comprehensive Plan adoption to reflect new growth nodes and centers
- Aligning with other parallel efforts:
 - Vancouver Comprehensive Plan
 - Vine BRT expansion
 - Vancouver Strategic Plan
 - Climate Action Framework
 - Interstate Bridge Replacement



TSP Adoption

City Council approved adoption of the 2024 Transportation System Plan on January 8!





Thank You



Brett.Setterfield@CityofVancouver.us | 360-487-7879 | cityofvancouver.us

