CLARK COUNTY STAFF REPORT

DEPARTMENT:	Public Works/Engineering & Construction Division/Real Property Services
DATE:	September 8, 2015
REQUESTED ACTION:	Approve and authorize the Acting County Manager to accept Statutory Warranty Deeds from Joel Aguilar-Partida and Angelica M. Aguilar for the NE 119th St (NE 87th Ave to NE 112th Ave) Road Project; Tax Parcel number 198326-000.
	X Consent Hearing County Manager

PI	IBI	IC	WO	RKS	GO	ALS:

\boxtimes	Provide safe and efficient transportation systems in Clark County
	Create and maintain a vibrant system of parks, trails and green spaces
\boxtimes	Continue responsible stewardship of public funds
\boxtimes	Promote family-wage job creation and economic development to support a thriving community
	Maintain a healthy, desirable quality of life
	Increase partnerships and foster an engaged, informed community
	Cultivate a nimble, responsive work force
	Make Public Works a great place to work

BACKGROUND

The project (CRP #342422) will improve NE 119th Street between NE 87th Avenue and NE 112th Avenue. This is the fourth project along NE 119th Street and will improve a section of roadway left unimproved between two other road projects. The parcel is 83,251 sq. ft. and is zoned R-5 (residential). Two-thirds of the site has significant hydric soils so any future improvements would have to be limited to the front one-third of the parcel. The Aguilars had listed their property for sale and contacted county staff after they became aware of the road project. The preliminary design for the project shows that the residence will be impacted by the project. The acquisition price is based on an appraisal.

COUNCIL POLICY IMPLICATIONS

None. Funds for this parcel (\$310,000.00) are included in the 2015-2020 Transportation Improvement Program and the 2015 Annual Construction Program.

ADMINISTRATIVE POLICY IMPLICATIONS

None.

COMMUNITY OUTREACH

This project has been involved in a public outreach program that included heads up mailings to property owners, residences and developers within the area.

BUDGET IMPLICATIONS

YES	NO	
X		Action falls within existing budget capacity.
	X	Action falls within existing budget capacity but requires a change of purpose within existing appropriation
	X	Additional budget capacity is necessary and will be requested at the next supplemental. If YES, please complete the budget impact statement. If YES, this action will be referred to the county council with a recommendation from the county manager.



BUDGET DETAILS

Local Fund Dollar Amount	\$310,000.00
Grant Fund Dollar Amount	
Account	Road Fund
Company Name	Not applicable

DISTRIBUTION:

Board staff will post all staff reports to The Grid. http://www.clark.wa.gov/thegrid/ Please contact Paulette Matison at extension 4975 when ready for pick up.

Ann	nman	12	
Tom Grang	n Man	0	
Engineering	& Constructi	ion Division Ma	anager
ADDDOVE	D. PM	SHINGTON	
CLARK CO	DUNTY, WA	SHINGTON	
BOARD O	F COUNTY	COUNCILO	RS
DATE:	SEPT. E	3,2015	
SR# S	R M	9-15	
A DDD OXE	D.		
APPROVE Mark McC		County Mana	ager
			4
DATE:			

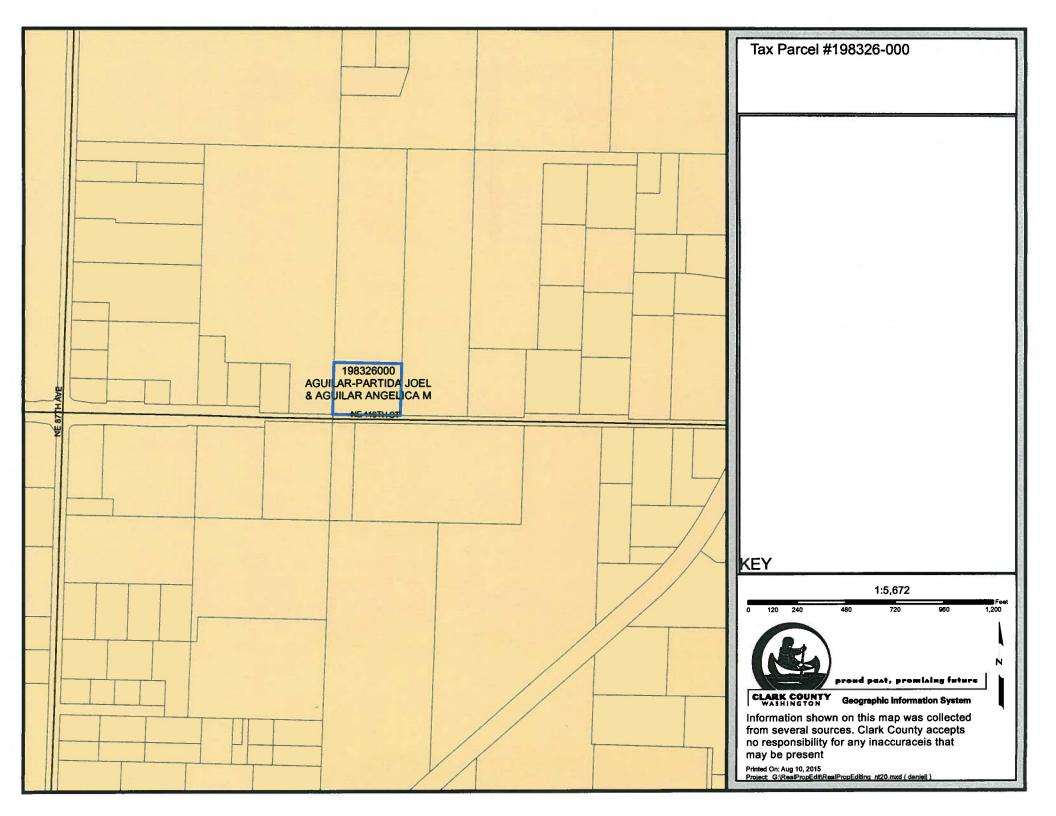
Heath H. Henderson, PE

Public Works Director/County Engineer

CLARK COUNTY, WASHINGTON RESOLUTION NO. 2015-09-07

IN THE MATTER OF A STATUTORY WARRANTY DEEDS TO CLARK COUNTY APPROVING THE ACQUISITION AND AUTHORIZING THE ACTING COUNTY MANAGER TO ACCEPT.

WHEREAS, the Board of C	county Councilors is in regular session this 8th day of
WHEREAS, it appears in the	ne best interest of Clark County to accept the following:
<u>Document</u> Statutory Warranty Deed (taking)	Data FROM: Joel Aguilar-Partida and Angelica M. Aguilar FOR: NE 119th St (NE 87th Ave to NE 112th Ave) CRP# 342422 Consideration: \$187,750.00
Statutory Warranty Deed (remainder)	FROM: Joel Aguilar-Partida and Angelica M. Aguilar FOR: NE 119th St (NE 87th Ave to NE 112th Ave) CRP# 342422 Consideration: \$122,250.00
NOW THEREFORE, IT document(s) be recorded and filed.	IS HEREBY RESOLVED that the hereinabove mentioned
IT IS FURTHER RESOLVE County Engineer, and in the records of the C	ED that copies of this resolution be filed with the County Auditor, County Councilors.
	BOARD OF COUNTY COUNCILORS CLARK COUNTY, WASHINGTON
10	on C
ATTEST:	David Madore, Chair
Rebecca Aitor Clerk of the Board	Jeanne E. Stewart, Councilor Tom Mielke, Councilor



Recording requested by: Clark County Public Works Real Property Services P.O. Box 9810 Vancouver, WA 98666-9810

Document Title: Statutory Warranty Deed

Grantors: Joel Aguilar-Partida and Angelica M. Aguilar

Grantee: Clark County, Washington

Legal Description: #29 Sec 28 T3N R2E WM

Additional Legal Description is attached as Exhibit "A"

Serial #: 198326-000 (14)

Project: NE 119th St (NE 87th Ave to NE 112th Ave)

CRP #: 342422

PW 15-55 STATUTORY WARRANTY DEED

THE GRANTORS, JOEL AGUILAR-PARTIDA and ANGELICA M. AGUILAR, husband and wife, for and in consideration of valuable consideration as set out in part below, conveys and warrants to CLARK COUNTY, a political subdivision of the State of Washington, the following described real estate situated in the County of Clark, State of Washington, to-wit:

SEE LEGAL DESCRIPTION ATTACHED HERETO, WHICH, BY THIS REFERENCE, IS INCORPORATED HEREIN

The Grantor represents and warrants that they are not aware of any hazardous or toxic waste, substance or material on or under the subject property.

NOTE: It is understood and agreed that the delivery of this deed is hereby tendered and the terms and obligations hereof shall not become binding upon Clark County, Washington, until this document is accepted and approved by the Clark County Board of County Councilors.

CONSIDERATIONS: One Hundred Thirty-two Thousand Two Hundred Fifty and No/100 Dollars (\$122,250.00).

Statutory Warranty Deed Serial #: 198326-000

Project: NE 119th St. (NE 72nd -117th Ave.)

CRP #: 340722

Dated this day of Augut, 2015.

Accepted on behalf of Clark County Clark County, Washington

Mark McCauley **Acting County Manager**

STATE OF WASHINGTON

COUNTY OF CLARK

I hereby certify that I know or have satisfactory evidence that JOEL AGUILAR-PARTIDA and ANGELICA M. AGUILAR are the persons who appeared before me, and said persons acknowledged that they signed this instrument and acknowledged it to be their free and voluntary act for the uses and purposes mentioned in the instrument.

DATE: 8-4-15

Notary Public in and for the State of WA residing at

My commission expires 5-6 (-/ 7

PAM MASON **NOTARY PUBLIC** STATE OF WASHINGTON **COMMISSION EXPIRES** MAY 1, 2017



proud past, promising future

CLARK COUNTY

Superior service that is responsive and cost justified


PUBLIC WORKS
COUNTY SURVEYOR'S OFFICE

EXHIBIT "A" NE 119th STREET – CRP # 342422 AGUILAR-PARTIDA REMAINDER PARCEL

A parcel of land lying in the southwest quarter of Section 28, Township 3 North, Range 2 East of the Willamette Meridian in Clark County, Washington, being more particularly described as follows:

All that portion of that parcel described in that Warranty Deed to Joel Aguilar-Partida and Angelica M. Aguilar, husband and wife, recorded August 27, 2007 under Auditor's file No. 4367501, records of Clark County, Washington, listed as Serial No. 198326-000, lying northerly of a line 50.00 feet northerly of, when measured at right angles to the centerline of Northeast 119th Street, as described in Exhibit "B", attached, all in Clark County, Washington.

This description contains 73,351 square feet as calculated by the double meridian distance method.



R014.doc



proud past, promising future

CLARK COUNTY

Superior service that is responsive and cost justified


PUBLIC WORKS
COUNTY SURVEYOR'S OFFICE

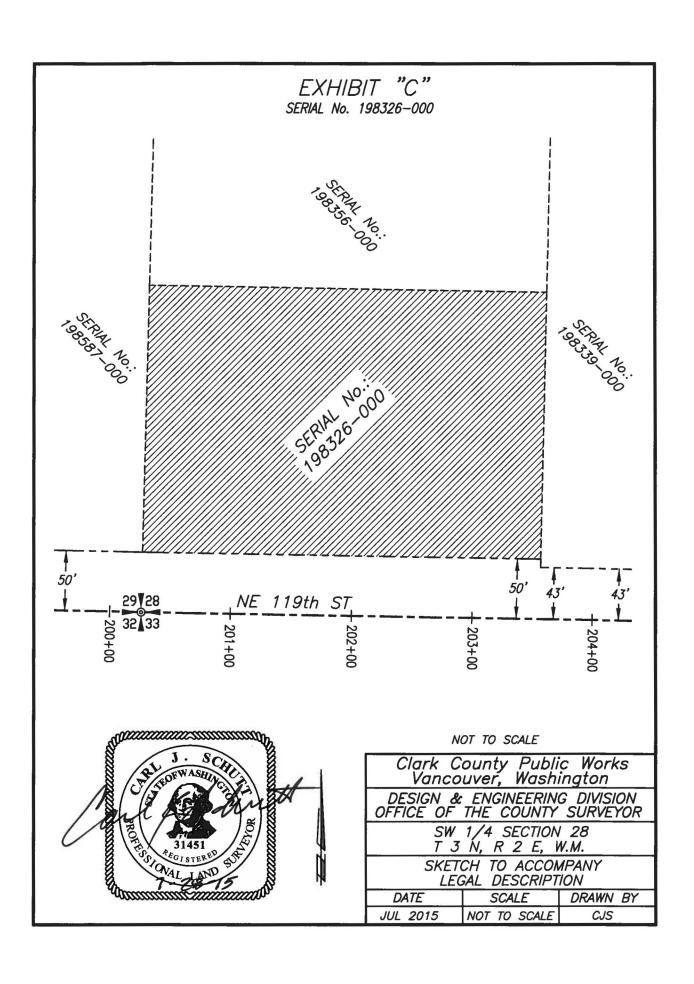
EXHIBIT "B" NE 119th ST CENTERLINE DESCRIPTION CRP #342422

A strip of land of varying width lying in Sections 27, 28, 29, 32, 33, and 34, Township 3 North, Range 2 East of the Willamette Meridian, the centerline of said strip being more particularly described as follows:

Beginning at a brass disk marking the south quarter corner of said Section 29, being designated as Engineers' station 173+71.42; thence South 88°36'15" East 2654.82 feet to a brass disk marking the southwest corner of said Section 28; thence South 88°58'32" East 2640.53 feet to a brass disk marking the south quarter corner of said Section 28; thence South 88°58'23" East 2641.26 feet to a brass disk marking the southwest corner of said Section 27; thence South 89°47'50" East 2658.57 feet to a brass disk marking the south quarter corner of said Section 27, and there terminating, all in Clark County, Washington.

Bearings are based on north line of the northeast quarter of Section 32, Township 3 North, Range 2 East of the Willamette Meridian, as being South 88°36'15" East between found monuments based on the Washington State Plane Coordinates System, South Zone, NAD83(91) adjustment. The control scheme is on file at the Clark County Surveyor's office.





Recording requested by: Clark County Public Works Real Property Services P.O. Box 9810 Vancouver, WA 98666-9810

Document Title: Statutory Warranty Deed

Grantors: Joel Aguilar-Partida and Angelica M. Aguilar

Grantee: Clark County, Washington

Legal Description: #29 Sec 28 T3N R2E WM

Additional Legal Description is attached as Exhibit "A"

Serial #: 198326-000 (14)

Project: NE 119th St (NE 87th Ave to NE 112th Ave)

CRP #: 342422

PW 15-56 STATUTORY WARRANTY DEED

THE GRANTORS, JOEL AGUILAR-PARTIDA and ANGELICA M. AGUILAR, husband and wife, for and in consideration of valuable consideration as set out in part below, conveys and warrants to CLARK COUNTY, a political subdivision of the State of Washington, the following described real estate situated in the County of Clark, State of Washington, to-wit:

SEE LEGAL DESCRIPTION ATTACHED HERETO, WHICH, BY THIS REFERENCE, IS INCORPORATED HEREIN

The Grantor represents and warrants that they are not aware of any hazardous or toxic waste, substance or material on or under the subject property.

Statutory Warranty Deed Serial #: 198326-000

Project: NE 119th St. (NE 72nd -117th Ave.)

CRP #: 340722

Dated this _____ day of __August 2015

Joel Aguilar-Partida

Angelica m. Aguilar

Accepted on behalf of Clark County Clark County, Washington

STATE OF WASHINGTON

Mark McCauley
Acting County Manager

COUNTY OF CLARK

I hereby certify that I know or have satisfactory evidence that JOEL AGUILAR-PARTIDA and ANGELICA M. AGUILAR are the persons who appeared before me, and said persons acknowledged that they signed this instrument and acknowledged it to be their free and voluntary act for the uses and purposes mentioned in the instrument.

DATE: 8-4-15

Notary Public in and for the State of WA residing at www. W

My commission expires

PAM MASON
NOTARY PUBLIC
STATE OF WASHINGTON
COMMISSION EXPIRES
MAY 1, 2017



Superior service that is responsive and cost justified


PUBLIC WORKS COUNTY SURVEYOR'S OFFICE

EXHIBIT "A" NE 119th STREET - CRP # 342422 AGUILAR-PARTIDA PARCEL

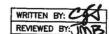
A parcel of land lying in the southwest quarter of Section 28, Township 3 North, Range 2 East of the Willamette Meridian in Clark County, Washington, being more particularly described as follows:

All that portion of that parcel described in that Warranty Deed to Joel Aguilar-Partida and Angelica M. Aguilar, husband and wife, recorded August 27, 2007 under Auditor's file No. 4367501, records of Clark County, Washington, listed as Serial No. 198326-000, lying southerly of a line 50.00 feet northerly of, when measured at right angles to the centerline of Northeast 119th Street, as described in Exhibit "B", attached, all in Clark County, Washington.

This description contains 9,900 square feet as calculated by the double meridian distance method.



X014.doc





proud past, promising future

WASHINGTON

Superior service that is responsive and cost justified

PUBLIC WORKS
COUNTY SURVEYOR'S OFFICE

EXHIBIT "B" NE 119th ST CENTERLINE DESCRIPTION CRP #342422

A strip of land of varying width lying in Sections 27, 28, 29, 32, 33, and 34, Township 3 North, Range 2 East of the Willamette Meridian, the centerline of said strip being more particularly described as follows:

Beginning at a brass disk marking the south quarter corner of said Section 29, being designated as Engineers' station 173+71.42; thence South 88°36'15" East 2654.82 feet to a brass disk marking the southwest corner of said Section 28; thence South 88°58'32" East 2640.53 feet to a brass disk marking the south quarter corner of said Section 28; thence South 88°58'23" East 2641.26 feet to a brass disk marking the southwest corner of said Section 27; thence South 89°47'50" East 2658.57 feet to a brass disk marking the south quarter corner of said Section 27, and there terminating, all in Clark County, Washington.

Bearings are based on north line of the northeast quarter of Section 32, Township 3 North, Range 2 East of the Willamette Meridian, as being South 88°36'15" East between found monuments based on the Washington State Plane Coordinates System, South Zone, NAD83(91) adjustment. The control scheme is on file at the Clark County Surveyor's office.

