
2016–2021 Transportation Improvement Program (TIP) Board of County Councilors' Work Session August 5, 2015 11:00 AM



Agenda

TIP Legalities Work Session Goal Recent Changes 2016–2021 TIP Updates Next Steps



Legalities

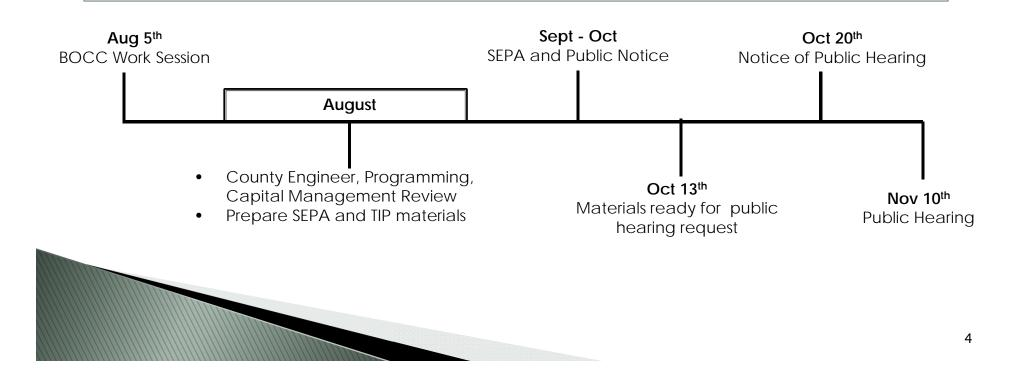
- All capital road projects to be in ACP/TIP.
- County Engineer to *"develop and apply"* priority programming – WAC 136–14.
- Board adopts before budget unanimous Board to later amend ACP.
- TIP follows adopted policies and Comprehensive Plan via the Capital Facilities Plan.

Legal Responsibility: RCW 36-81-121 and WAC 136-16-010.

Goal of this Work Session

- Approve the changes to the:
 - 2016–2021 Transportation Improvement Program
 - 2016 Annual Construction Program

... To adopt these programs in November or before the Budget per state mandate.

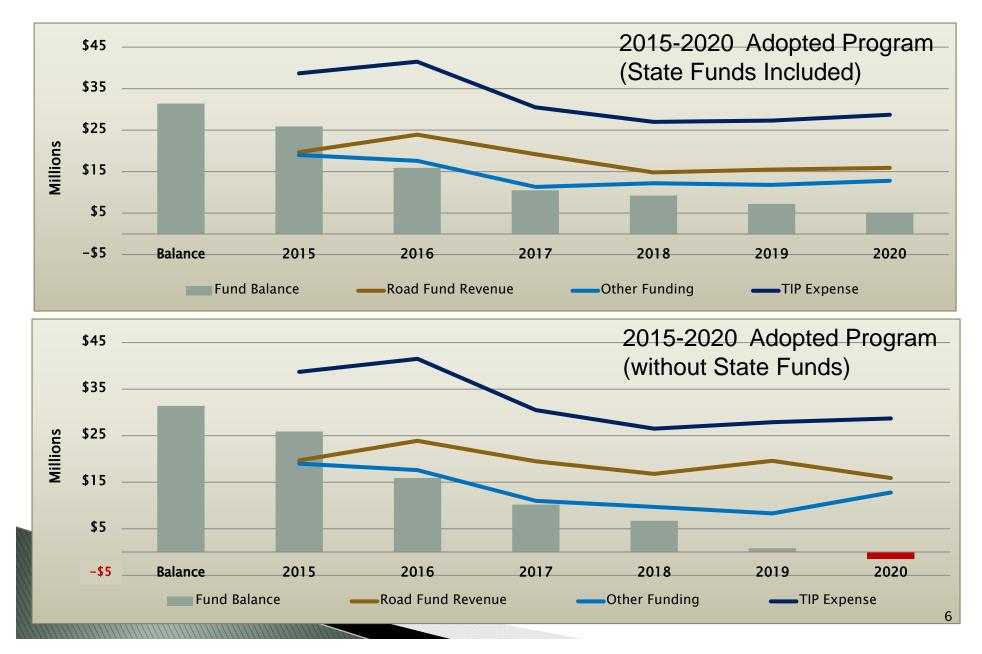


Recent Changes from 2015 Adoption

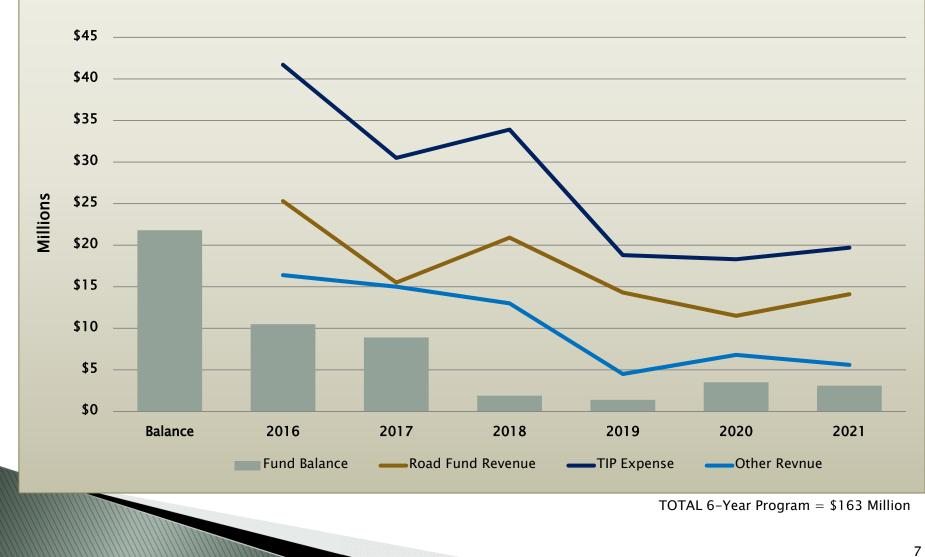
- Lost Revenue (mainly state funding and leveraging abilities)
- 8 year gap in funding for 179th
 Street Area Improvements
- Realign projects to adjust to changes



Adopted Transportation Program (state vs. no state funding)



2016 Updated Transportation Program



Updated 2016–2021 Project Schedules

Project	Phase	2015-20 Adopted Date	2016–21 Updated Date
Rye E/W Connector (NE 40th Avenue – NE 47th Avenue)	CN	2017	2021
NE 40th Avenue (NE 63rd Street – Railroad Crossing)	CN	2017	2022
NE 99th Street	PE/ROW	2015	2016/2019
(NE 94th Avenue – NE 117th Avenue) \$200k in 2016 to complete major design aspects	CN	2018	2022
NE Salmon Creek Avenue	PE/ROW	2018	2022
(WSUV Entrance – NE 50th Avenue)	CN	2023/24	2025
NE 72nd Avenue (NE 122nd Street – NE 133rd Street) – partial PE/ROW– Pick up in 2027	PE	2018	2021

PE = Preliminary Engineering ; ROW = Right-of-Way Acquisition ; CN = Construction

Updated 2016-2021 Project Design/ROW Schedule

Under Design and Right-of-Way (ROW) Acquisition

NE 10th Avenue (NE 154th Street to NE 164th Street NE 119th Street (NE 50th Avenue to NE 72nd Avenue) Highway 99 / NE 99th Street Intersection NE 119th Street (NE 87th Avenue to NE 112th Avenue) NE 99th Street / NE 117th Avenue Intersection

Grant Pending

Early Planning / Design:

NE 179th Street Area Improvements (County Roads Only) NE 10th Avenue (NE 149th Street to NE 154th Street) NE 99th Street (NE 94th Avenue to NE 117th Avenue) Rye E/W Connector (NE 40th Avenue to NE 47th Avenue) NE 40th Avenue (Minnehaha to Railroad Crossing)

Ongoing Program Projects under Design and ROW:

Preservation Program Sidewalk, Signal, Guardrail Safety Projects

Grants Pending

Updated 2016–2021 (Adopted in November) Project Construction Schedule

2015		2016	2017		2018	20	019-21		Post 2021
<u>Big Tree, Brush Prairie,</u> <u>Fifth Plain Creek, Van</u> <u>Atta Bridges (\$4.4M)</u>	<u>NE 94th Avenue (\$8.9M)</u> Padded Parkway to NE 99 th St.				10th Avenue (\$21.7M) 154 th St. to NE 164th St.				venue (\$10.2M) it. to NE 154th St.
NE 47th Avenue (\$7.8M)NE 99th Street / SR-503 IntersectionNE 78 th Street Intersection (\$3.24M)NE 68 th St. to NE 78 th St. (\$4.6M)			tersection (\$3.8)	<u>M)</u>				ay 99 (\$10M) t. to NE 107 th St.	NE 99th Street (\$12.4M) NE 94 th Av. to SR-503 (may be built in 2 phases)
<u>Orchards Traffic Signal Optimization (TSO) (\$5.3M)</u> NE 55 th Av. to NE Ward Rd							<u>119th Street (\$15M)</u> th Av. to NE 113th Av.		<u>NE 179th Street/I-5 Interchange</u> <u>Area (County roads) (\$30M+)</u>
<u>NE 119th Street (\$23M)</u> NE 72nd Av. to NE 87th Av.			Manley Road 3R and Blair 2R Improvements (\$5.4M)			<u>NE 40th Avenue (\$4M)</u> (Minnehaha to Railroad Crossing)		NE 72nd Avenue (\$30M) NE 122 nd St. to 219 th St (built in phases)	
<u>Hazel Dell Avenue,</u> <u>NW 68th Street, &</u> <u>Salmon Creek Avenue</u> <u>Sidewalks (\$1.6M)</u>	<u>NE 107th Avenue, NE 131st Avenue, & NE 58th Street</u> <u>Sidewalks (\$2M)</u>			V			<u>NE 299th Street Improvements-21</u> (\$1.2M, - Build if grants awarded		
Sunset Falls Reconstruction		Cedar Creek Bridge (\$3.3M) NE Etna Rd. at Cedar Creek Brush Prairie Bridge (\$0.6M)							<u>Rye E/W Connector</u> NE 40th Av. to NE 47th Av.
<u>(\$3.1M)</u>	<u>NW Ca</u>	arty Road Culvert (\$2.3M)	<u>Ongoing Program</u> – Various Sidewalk/Walkway Projects (\$0.7M - \$1M+/ year)						
Ongoing Program (OGP)- Various Road Preservation (\$6M - \$9M / year) and Culvert/Slide replacements/Repairs and Rural Road Projects (\$0.5-3M+/ year)									
Ongoing Program – Various Safety projects to replace /upgrade signs, striping, intersections, guardrail, traffic signals. (\$1M to \$3M+/year)									

Blue = Tier 1- Projects Under Construction by 2016 and/or state/fed funding partnerships attached

<u>Green</u> = Next Tier- Projects in the CFP, next in priority per evaluation system

Next Steps

- September State Environmental Protection Act (SEPA)
- October Notice of Hearing on Consent
- November Adopt 2016–21 Transportation Improvement Program & 2016 Annual Construction Program
- > 2015 Amendment
- BOCC Questions