CLARK COUNTY RURAL INDUSTRIAL LAND BANK

Development Regulations

1.0	Introduction	
2.0	Conceptual Master Plan	
3.0	Rural Industrial Land Bank Regulatory Requirements	
	- · · · · · · · · · · · · · · · · · · ·	
	Immary of Amendments	
	0.230.085 Employment Districts (IL, IH, IR, BP)	
	0.520.075 Rural Industrial Development Master Plan	
40	0.520.070 Master Planned Development	32
40	0.560.010 Plan Amendment Procedures	36

1.0 INTRODUCTION

In 1996, the Growth Management Act (GMA), RCW 36.70A, was amended to allow major industrial developments to be sited outside of urban growth areas (UGAs). RCW 36.70A.367 allows counties to establish up to two rural industrial land banks (RILBs) with the intent that they develop as industrial properties. Key steps in the RILB process include the following:

- Identifying locations suited to major industrial use,
- Identifying the maximum size of the bank area,
- Developing a programmatic environmental review, and
- Developing comprehensive plan amendments and development regulations for the bank and future specific major industrial developments.

In 2014, Clark County received a docket application to establish an RILB on properties that straddle SR 503 north of the Vancouver UGA:

- Ackerland property west of 117th Avenue, 223.72 acres.
- Lagler property east of 117th Avenue, 378.71 acres.

Exhibit 1 below shows these areas.

Presently the zoning for both properties is Agriculture (AG-20). The requested zoning is Light Industrial (IL). The IL zone uses are listed in Clark County Code (CCC) Section 40.230.085. The proposed zoning of IL is consistent with CCC Section 40.520.075.B that specifies this zone when designating an RILB.

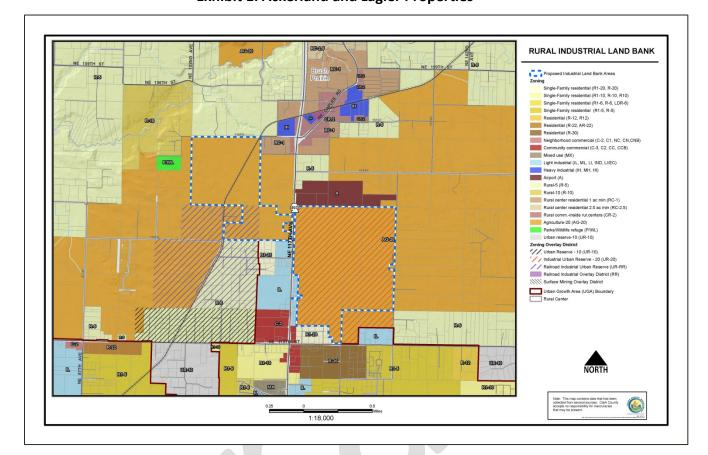


Exhibit 1. Ackerland and Lagler Properties

Source: Clark County GIS August 2014

Consistent with RCW 36.70A.367 and CCC Section 40.520.075, this document:

- Presents a conceptual master plan illustrating the feasibility of light industrial uses on the docket property, including developable areas and circulation. This conceptual master plan has guided proposals for draft development regulations in this document.
- Describes GMA requirements and County Code requirements for development regulations.
- Provides draft development regulations that will guide future development consistent with the conceptual master plan.

An appendix is also provided with example regulations in other jurisdictions.

2.0 CONCEPTUAL MASTER PLAN

CCC 40.520.075 promotes the development of a master plan in part to assure coordinated and cohesive planning, and predictability to the community and applicants on the type and nature of the development. The master plan is to be processed as part of the application for the land bank designation in the Comprehensive Plan.

Steps in the development of a master plan to date include: developing master plan goals and objectives, evaluating environmental conditions of the site, and sharing preliminary assessments and the concept plan with the public.

Summary goals of the Clark County RILB conceptual master plan are compatibility, sustainability, flexibility, and consistency. Objectives address coordination and cohesiveness, environmental protection, low impact development, adequate roadway and site infrastructure, rail access, and predictability. See Exhibit 2.

Exhibit 2. Master Plan Objectives

Rural Industrial Land Bank

Preliminary Guiding Principles

Master Plan Goals

- A. Develop a vision for the master plan that is compatible with the surrounding land uses and creates long term value for both the community and the industrial users.
- B. Develop a master plan that promotes sustainable development by minimizing our environmental impacts, protecting the natural resources and reducing waste.
- C. Anticipate changing market and industrial needs and maintain the flexibility required for a variety of light industrial uses.
- D. Support the creation of a rural industrial land bank per the criteria set forth in the Growth Management Act (GMA), RCW 36.70A.

Master Plan Objectives

- 1. Adhere to the requirements set forth in CCC 40.520.075. Create a coordinated and cohesive master plan that can be easily streamlined through the development review and approval process.
- Ensure the master plan respects and preserves critical areas functions and values, and develop a stormwater solution that mimics the natural hydrology of the site while developing buffers both internally and externally. Incorporate low impact development strategies.
- Address and evaluate the site criteria for industrial lands against the existing conditions to ensure infrastructure requirements are met and to maximize the land value.
- 4. Develop a roadway and site infrastructure backbone that allows for phased development based on the market needs.
- 5. Coordinate infrastructure analysis and planning with public and private agencies so that their long term planning can anticipate the future light industrial development.
- 6. Ensure that rail access and/or a loop is accommodated as part of the master plan.
- 7. Promote a master plan that provides a level of predictability for future light industrial based developers and the County through the flexibility of standards and consolidated reviews.



To implement the RILB conceptual master plan goals and objectives, and following a review of critical areas, traffic, utilities, and agricultural activities on the docket site, a draft conceptual master plan has been developed for the docket site. This conceptual master plan was presented at a public meeting in April 2015. It is continuing to be evaluated and refined. See Exhibit 3.

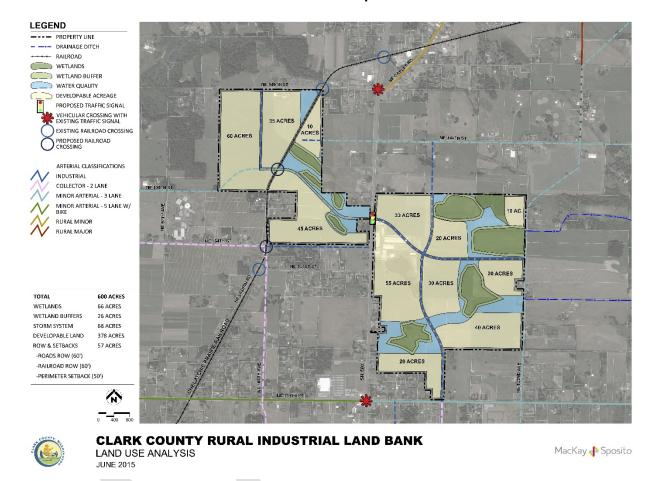


Exhibit 3. Docket Site Conceptual Master Plan

Source: MacKay Sposito 2015

The RILB docket application has been under review consistent with CCC 40.520.075 Rural Industrial Development Master Plan and CCC 40.560.010 Plan Amendment Procedures. As a result a conceptual master plan has been formulated to consider the viability of the site to meet RILB requirements and to guide the formulation of regulations.

It should be noted that alternative sites are under consideration per RILB requirements and are addressed under separate cover. The draft development regulations are designed to implement the docket site conceptual master plan in Exhibit 3, but would also be applicable to other alternative sites.

3.0 RURAL INDUSTRIAL LAND BANK REGULATORY REQUIREMENTS

GMA directs that as part of designating a RILB, a county must adopt development regulations that achieve certain criteria regarding land use compatibility, transportation, infrastructure, environmental protection, and service delivery.

RCW 36.70A.367 (3) In concert with the designation of an industrial land bank area, a county shall also adopt development regulations for review and approval of specific major industrial developments through a master plan process. The regulations governing the master plan process shall ensure, at a minimum, that:

- (a) Urban growth will not occur in adjacent nonurban areas;
- (b) Development is consistent with the county's development regulations adopted for protection of critical areas;
- (c) Required infrastructure is identified and provided concurrent with development. Such infrastructure, however, may be phased in with development;
- (d) Transit-oriented site planning and demand management programs are specifically addressed as part of the master plan approval;
- (e) Provision is made for addressing environmental protection, including air and water quality, as part of the master plan approval;
- (f) The master plan approval includes a requirement that interlocal agreements between the county and service providers, including cities and special purpose districts providing facilities or services to the approved master plan, be in place at the time of master plan approval;
- (g) A major industrial development is used primarily by industrial and manufacturing businesses, and that the gross floor area of all commercial and service buildings or facilities locating within the major industrial development does not exceed ten percent of the total gross floor area of buildings or facilities in the development. The intent of this provision for commercial or service use is to meet the needs of employees, clients, customers, vendors, and others having business at the industrial site, to attract and retain a quality workforce, and to further other public objectives, such as trip reduction. These uses may not be promoted to attract additional clientele from the surrounding area. Commercial and service businesses must be established concurrently with or subsequent to the industrial or manufacturing businesses;
- (h) New infrastructure is provided for and/or applicable impact fees are paid to assure that adequate facilities are provided concurrently with the development. Infrastructure may be achieved in phases as development proceeds;
- (i) Buffers are provided between the major industrial development and adjacent rural areas;
- (j) Provision is made to mitigate adverse impacts on designated agricultural lands, forest lands, and mineral resource lands; and
- (k) An open record public hearing is held before either the planning commission or hearing examiner with notice published at least thirty days before the hearing date and mailed to all property owners within one mile of the site.

Clark County Code (CCC) Section 40.520.075.F indicates that development regulations can incorporate regulations "as is" from the county code or propose new development standards. Development regulations are to address:

- a. Permitted, accessory and conditional uses and uses permitted with administrative review;
- b. Floor area ratios for office, commercial and industrial development, where permitted;
- c. Maximum building heights;
- d. Maximum lot coverage (building and impermeable surface);
- e. Setbacks;
- f. Minimum spacing between buildings;
- g. Circulation/access to and within each lot and/or area;
- h. Landscaping requirements (minimum landscaped area);
- i. Open space;
- j. Parking requirements (location, design, amount);
- k. Street standards;
- I. Signage; and
- m. Handicapped accessibility.

4.0 SUMMARY OF AMENDMENTS

This section proposes amendments that customize the IL zone standards to meet the requirements of RCW 36.70A.367 (3) and CCC 40.520.075.F. The key changes are described below and presented in track changes in detail:

- Land Uses: For the most part IL zone uses are carried forward, but some are limited either due to potential incompatibilities with onsite industrial uses or abutting rural residential uses.
- Perimeter Setback: A 100-foot perimeter setback is proposed that is greater than the standard setback for the IL zone.
- Landscaping: A dense screen and berming is proposed within the 100-foot perimeter setback.
- Street Standards and Stormwater Quality: Private road standards are included to be more compatible with the concept of the regional stormwater and rural character of the industrial land bank.

40.230.085 Employment Districts (IL, IH, IR, BP)

- A. Purpose. The purpose of this section is to provide for a wide range of noncommercial economic development and employment opportunities that limit residential, institutional, commercial, office and other nonindustrial uses to those necessary for the convenience and support of such development and opportunities.
- B. Applicability. The regulations in this section shall be applicable in the following zoning districts:
 - 1. Industrial (I) Districts.

- a. Light Industrial District (IL). The light industrial district is intended to provide for those less-intensive industrial uses which produce little noise, odor and pollution. It also provides for resource-based uses and service uses that are deemed compatible with light industrial uses.
- b. Business Park (BP) District. The Business Park district provides for the development of uses including limited light manufacturing and wholesale trade, light warehousing, business and professional services, research, business, and corporate offices, and other similar compatible or supporting enterprises not oriented to the general public.
- c. Railroad Industrial District (IR). The railroad industrial district is intended to provide for those industrial uses that are most suited for and can take advantage of locations along the county's rail line.

Consultant Note: Applicability is based on master plan objectives, GMA provisions for RILB, and current IL zone intent. We propose an overlay on top of IL zoning to distinguish different uses and development standards.

- d. Light Industrial Rural Industrial Land Bank (RILB) Overlay. The light industrial rural industrial land bank district overlay is applied in conjunction with the IL base zone. This overlay is intended to provide for industrial and manufacturing businesses which provide a variety of employment uses which produce little noise, odor and pollution. Development standards are intended to promotes sustainable development by minimizing environmental impacts, protecting natural resources, reducing waste, promoting compatibility with the surrounding land uses, avoiding urban growth in areas designated for long-term rural or resource-based activity, and creating long term value for both the community and the industrial users.
- 2. Heavy Industrial District (IH). The heavy industrial district is intended to preserve, enhance and create areas containing industrial and manufacturing activities which are potentially incompatible with most other uses.
- C. Uses. The uses set out in Table 40.230.085-1 are examples of uses allowable in the Industrial and Business Park zoning districts.
 - "P" Uses allowed subject to approval of applicable permits.
 - "C" Conditional uses which may be permitted, subject to the approval of a conditional use permit as set forth in Section 40.520.030.
 - "X" Uses specifically prohibited.

The list of uses is based on the 2012 North American Industrial Classification System (NAICS), http://www.naics.com/search.htm. NAICS is organized in a hierarchical structure as follows:

- Sector (two (2) digit);
- Subsector (three (3) digit);
- Industry groups (four (4) digit); and
- Industry (five (5) digit).

In Table 40.230.085-1, each line is intended to include all lower divisions within it. If a specific Industry Group or Industry is separately called out on its own line in the table under a subsector, it is to be separately regulated, but all other Industry Groups or Industry under a subsector not listed will be regulated the same as the subsector. Where no Industry Group or Industry is separately called out, the use category is intended to apply generally to uses within the subsector.

The use categories apply to the industry sector of the user and are not intended to be applied individually to floor areas within each use category.

Table 40.230.085-1. Uses	IL	IH	IR	ВР	<u>IL-RILB</u>
--------------------------	----	----	----	----	----------------

2012 N	2012 North American Industrial Classification System (NAICS)											
A. Resourc	e Uses.											
suc	sultant Note: Agriculture allowed in all zones in co h as forestry and hunting unlikely, but maintaining s per use pattern in all other zones.											
	ket application indicates support for agriculture in ustrial purposes.	open :	space ur	used fo	r	-						
11 Agriculture, Forestry, Fishing and Hunting												
111	Crop production	Р	Р	Р	Р	<u>P</u>						
112	Animal production	Р	Р	Р	Р	<u>P</u>						
113	Forestry and logging	Р	Р	Р	Р	<u>P</u>						
114	Fishing, hunting and trapping	Р	Р	Р	Р	<u>P</u>						
115	Support activities for agriculture and forestry	Р	Р	Р	Р	<u>P</u>						
21 Mining												
211	Oil and gas extraction	X										
212	Mining (except oil and gas)	Χ	C ⁴	C^4	Χ	X						
	Nonmetallic mineral mining and quarrying	Х	P^4	P^4	X	X						
213	Support activities for mining	Χ	C ⁴	C ⁴	X	X						
22 Utilitie												
	Utilities											
221	Consultant Note: Power generation and se be large uses of land and limit ability to pl the site and are proposed as conditional u	ace oth										
	22111 Electric Power Generation	Р	Р	Р	С	<u>C</u>						
	22112 Electric Power Transmission P P P P P and Distribution											
	22121 Natural Gas Distribution	Р	Р	Р	Р	<u>P</u>						
	Water Supply and Irrigation Systems	Р	Р	Р	Р	<u>P</u>						
	22132 Sewage Treatment Facilities	Р	Р	Р	С	<u>C</u>						

2012 N		40.230.085-1. n Industrial C (NAICS)	Uses assification System	IL	IH	IR	ВР	IL-RILB Overlay
23 Constru	uction	(NAICS)						
	Construction	of Buildings		P ⁵	P ⁵	P ⁵	P ⁵	<u>P⁵</u>
			on Compton ation	г Р ⁵	г Р ⁵	г Р ⁵	г Р ⁵	<u>r</u> <u>P</u> ⁵
237	·	_	ng Construction	Р Р ⁵	Р Р ⁵	Р Р ⁵	Р Р ⁵	
238		ade Contracto	P	P	P	P	<u>P</u> ⁵	
		ls for building equipment ar	Р	Р	Р	Χ	<u>P</u>	
B. Manufa	cturing Uses							
311	Food manufa	acturing		Р	Р	Р	Х	<u>P</u>
	3	Anima proces	Consultant Note: Limit in RILB to improve compatibility with adjacent uses.	С	Р	Р	X	X
		3118	Retail bakeries	Р	Р	Р	Р	<u>P</u>
312	Beverage an	d tobacco pro	duct manufacturing	Р	Р	Р	Р	<u>P</u>
313	Textile mills			Р	Р	Р	Χ	<u>P</u>
314	Textile produ	uct mills		Р	Р	Р	Χ	<u>P</u>
315	Apparel mar	nufacturing		P^2	P^2	P^2	Х	<u>P</u> ²
316	Leather and	allied product	manufacturing					
	3161 Le	ather and hid	e tanning and finishing	Χ	Р	Р	Х	<u>X</u>
	3162 Fo	otwear manu	facturing	Р	Р	Р	Р	<u>P</u>
		her leather ar anufacturing	nd allied product	Р	Р	Р	Р	<u>P</u>
321	Wood produ	ıct manufactu	ring					
	3211 Sa	wmills and wo	ood preservation	Χ	Р	Р	X	<u>X</u>
		eneer, plywoo ood product n	d, and engineered nanufacturing	X	Р	Р	X	X

Та	ble 40.230.085-1. Uses					II DII D
2012 North Ame	rican Industrial Classification System (NAICS)	IL	IH	IR	ВР	IL-RILB Overlay
	321214 Truss manufacturing	Р	Р	Р	Х	<u>P</u>
3219	Other wood product manufacturing	Р	Р	Р	Χ	<u>P</u>
322 Paper m	anufacturing					
3221	Pulp, paper and paperboard mills	Χ	Р	Р	Χ	X
3222	Converted paper product manufacturing	Р	Р	Р	Р	<u>P</u>
323 Printing	and related support activities	Р	Р	Р	Р	<u>P</u>
324 Petroleu	m and coal products manufacturing	Χ	Р	Р	Χ	X
325 Chemica	l manufacturing	Χ	Р	Р	Χ	X
3254	Pharmaceutical and medicine manufacturing	Р	P	P	X	<u>P</u>
3256	Soap, cleaning compound, and toilet preparation manufacturing	Р	Р	Р	Х	<u>P</u>
326 Plastics a	and rubber products manufacturing	Р	Р	Р	Χ	<u>P</u>
327 Nonmet	allic mineral product manufacturing					
3271	Clay product and refractory manufacturing	Р	Р	Р	X	<u>P</u>
3272	Glass and glass product manufacturing	Р	Р	Р	Χ	<u>P</u>
3273	Cement and concrete product manufacturing	Р	Р	P	X	<u>P</u>
	327310 Cement manufacturing	Х	Р	Р	Х	X
	Ready-mix 327320 concrete manufacturing	X	Р	Р	X	X
3274	Lime and gypsum product manufacturing	Х	Р	Р	Х	X
3279	Other nonmetallic mineral product manufacturing	Х	Р	Р	Х	<u>X</u>

		Tak	ole 40.230.085-1. Use	es					W DW D
201	12 No	orth Amei	rican Industrial Classi (NAICS)	fication System	IL	IH	IR	ВР	IL-RILB Overlay
3	31	Primary r	metal manufacturing		Χ	Р	Р	Χ	X
3	32	Fabricate	ed metal product man	ufacturing					
		3321	Forging and stamping	ng	Р	Р	Р	Χ	<u>P</u>
		3322	Cutlery and hand to	ol manufacturing	Р	Р	Р	Р	<u>P</u>
		3323	Architectural and str manufacturing	ructural metals	Р	Р	Р	X	<u>P</u>
		3324	Boiler, tank, and ship manufacturing	pping container	Р	Р	Р	X	<u>P</u>
		3325	Hardware manufact	uring	Р	Р	Р	Χ	<u>P</u>
		3326	Spring and wire prod manufacturing	duct	Р	Р	Р	X	<u>P</u>
		3327	Machine shops		P	Р	Р	С	<u>P</u>
		3328	Coating, engraving, lallied activities	heat treating, and	Р	Р	Р	Х	<u>P</u>
			332813	Electroplating, plating, polishing, anodizing, and coloring	С	Р	Р	x	<u>C</u>
		3329	Other fabricated me manufacturing	etal product	Р	Р	Р	X	<u>P</u>
3	33	Machine	ry manufacturing		Р	Р	Р	С	<u>P</u>
3	34	Compute	er and electronic prod	uct manufacturing	Р	Р	Р	Р	<u>P</u>
3	35	Electrical manufac	equipment, appliand turing	e, and component	Р	Р	Р	Р	<u>P</u>
3	36	Transpor	tation equipment ma	nufacturing	Р	Р	Р	Χ	<u>P</u>
			336991	Motorcycle, bicycle, and parts manufacturing	Р	Р	Р	Р	<u>P</u>
3	37	Furniture	e and related product	manufacturing	Р	Р	Р	Х	<u>P</u>
3 3	334 335 336	3325 3326 3327 3328 3329 Machiner Compute Electrical manufact Transpor	Machine shops Coating, engraving, allied activities Other fabricated memanufacturing ry manufacturing ry manufacturing er and electronic producturing tation equipment ma 336991	uring duct heat treating, and Electroplating, plating, polishing, anodizing, and coloring etal product uct manufacturing ee, and component nufacturing Motorcycle, bicycle, and parts manufacturing	P P C P P P	P P P P P P	P P P P P	х х х х х Р Р	Р Р Р Р Р Р Р

	Tabl	e 40.230	.085-1. Uses					W DWD
2012 N	orth Ameri	can Indu (NA	strial Classification System ICS)	IL	IH	IR	ВР	IL-RILB Overlay
339	Miscellane	eous mar	nufacturing	Р	Р	Р	Р	<u>P</u>
C. Wholes	ale Trade							
423	Wholesale prohibited		urable goods (retail sales	Р	Р	Р	P	<u>P</u>
424	Wholesale prohibited		ondurable goods (retail sale	es _P	Р	Р	P	<u>P</u>
425	Wholesale brokers	e electror	nic markets and agents and	Р	Р	Р	Р	<u>P</u>
D. Retail T	rade							
	Retail sale	s of prod	ucts fabricated on site	P^1	P^1	P^1	P^1	<u>P</u> ¹
	Constructi	ion and i	ndustrial equipment sales	Р	Р	Р	Χ	<u>P</u>
	4411	Automot	ive dealers	Χ	Χ	Χ	Χ	X
	4412	Other mo	otor vehicle dealers	Χ	Χ	Χ	Χ	X
		Automot tire store	ive parts, accessories, and	P^1	P^1	P^1	P^1	<u>P</u> ¹
	4441	Building	material and supplies deale	rs P	Χ	Χ	Χ	<u>P</u>
		44412	Paint and wallpaper stores	s P ¹	Χ	Χ	Χ	<u>P</u> ¹
		44413	Hardware stores	P^1	Χ	Χ	Χ	<u>P</u> ¹
445	Food and	Beverage	Stores	P^1	Χ	Χ	P^1	<u>P</u> ¹
	44512	Convenie	ence stores	P^1	P^1	P^1	P^1	<u>P</u> ¹
446	Health and	d person	al care stores	P^1	Χ	Χ	P^1	<u>P</u> ¹
447	Gasoline stations				С	С	С	<u>C</u>
448	Clothing and clothing accessories stores				Χ	Χ	P^1	<u>P</u> ¹
451	Sporting g	goods, ho	bby, book and music stores	P^1	Χ	Χ	P^1	<u>P</u> ¹
452	General m	nerchand	ise stores	Χ	Χ	Χ	Χ	<u>X</u>
453	Miscellane	eous stor	e retailers	P^1	Χ	Χ	P^1	<u>P</u> ¹

	Tal	ble 40.2	230.085-1. Uses					
2012 N	orth Ame		dustrial Classification System NAICS)	IL	IH	IR	ВР	<u>IL-RILB</u> <u>Overlay</u>
454	Non-stor	e retail	ers	Р	Х	Х	Р	<u>P</u>
		Fuel d	ealers	_				
	45431		Consultant Note: Limit similar to gas station; greater review process to assure compatibility with surrounding uses.	Р	Р	Р	X	<u>C</u>
E. Transpo	ortation an	nd ware	housing					
482	Rail trans	sportat	ion	Р	Р	Р	Χ	<u>P</u>
483	Water Tr	anspor	tation	Χ	Р	Χ	Χ	<u>X</u>
484	Truck tra	nsport	ation	Р	Р	Р	Р	<u>P</u>
485	Transit a	nd grou	und passenger transportation	Р	Р	Р	Р	<u>P</u>
486	Pipeline	transpo	ortation	Р	Р	Р	Р	<u>P</u>
487	Scenic ar	nd sight	seeing transportation	Р	Р	Χ	Χ	<u>P</u>
488	Support	activitie	es for transportation	Р	Р	X	Χ	<u>P</u>
	4882		ort activities for rail portation	Р	Р	Р	X	<u>P</u>
	4883		ort activities for water portation	Х	Р	Р	X	X
	4884		ort activities for road portation	Р	X	X	X	<u>P</u>
	4885	Freigh	t transportation arrangement	Р	Р	Р	Р	<u>P</u>
	4889		support activities for portation	Р	Р	Р	Р	<u>P</u>
491	Postal Se	ervice		Р	Р	Р	Р	<u>P</u>
492	Couriers	and me	essengers	Р	Р	Р	Р	<u>P</u>
493	Warehou	using ar	nd storage	Р	Р	Р	Р	<u>P</u>
F. Informa	ntion							
511	Publishin	ng indus	tries	Р	Р	Р	Р	<u>P</u>

	Table 40.230	.085-1. Uses					II DII D
2012 N		strial Classification System ICS)	IL	IH	IR	ВР	IL-RILB Overlay
512	Motion picture and	d sound recording industries	Р	Р	Р	Р	<u>P</u>
515	Broadcasting (exce	ept Internet)	Р	Р	Р	Р	<u>P</u>
516	Internet publishing	g and broadcasting	Р	Р	Р	Р	<u>P</u>
517	Telecommunicatio	ns	Р	Р	Р	Р	<u>P</u>
	5172 Wireless	communications carriers	P/C ⁷	P/C ⁷	P/C ⁷	P/C ⁷	<u>P/C⁷</u>
518	Internet service pr and data processin	oviders, web search portals, g services	Р	Р	Р	Р	<u>P</u>
519	Other information	services	Р	Р	Р	Р	<u>P</u>
52 Finance	e and insurance		Χ	Χ	Χ	Р	X
	5221 Branch be service)	P^1	P^1	Х	Р	<u>P</u> ¹	
524	Insurance carriers	and related activities	Р	X	Χ	Р	<u>P</u>
53 Real es	tate and rental and	leasing					
531	Offices of real esta	te agents and brokers	Р	Χ	Χ	Р	<u>P</u>
532	Rental and leasing	services	Р	Χ	Χ	Р	<u>P</u>
		cial and industrial machinery pment rental and leasing	P	Р	Р	X	<u>P</u>
533	Lessors of nonfina copyrighted works	ncial intangible assets (except)	X	Х	Х	Р	<u>X</u>
54 Profess	sional, Scientific, and	d Technical Services					
541	Professional, scien	tific, and technical services	Р	Χ	Χ	Р	<u>P</u>
	54135	Building Inspection services	Р	Х	Х	Р	<u>P</u>
	54136	Geophysical surveying and mapping services	Р	X	Х	Р	<u>P</u>
	54137	Surveying and mapping (except geophysical services)	Р	Х	X	Р	<u>P</u>
	54138	Testing laboratories	Р	X	Χ	Р	<u>P</u>

Tal	ole 40.230.085-1. Uses					и вив
2012 North Ame	rican Industrial Classification System (NAICS)	IL	IH	IR	ВР	IL-RILB Overlay
	54194 Veterinary services	Р	Р	Χ	Р	<u>P</u>
55 Management of	Companies and Enterprises					
551 Manager	ment of companies and enterprises	Р	X	Χ	P	<u>P</u>
56 Administrative a	nd Support and Waste Management and	Remedi	ation Se	ervices		
561 Administ	rative and support services	Р	Χ	X	Р	<u>P</u>
5616	Investigation and security services	Р	X	X	Р	<u>P</u>
5617	Services to buildings and dwellings	Р	Χ	Χ	Р	<u>P</u>
5619	Other support services	Р	Χ	Χ	Р	<u>P</u>
562 Waste m	anagement and remediation services	C ⁶	C_{e}	C ⁶	Χ	<u>C</u> ⁶
61 Educational servi	ces					
611 Educatio	611 Educational services					<u>C</u>
	Elementary and secondary schools					
6111	Consultant Note: Schools unlikely given location of nearby schools. Would not be a use that fits the intent of RILB.	С	С	X	С	X
6112	Junior colleges	С	С	Χ	С	<u>C</u>
6113	Colleges and universities	С	С	Χ	С	<u>C</u>
6114	Business schools and computer and management training	С	С	X	Р	<u>C</u>
6115	Technical and trade schools	Р	Р	Р	Р	<u>P</u>
	611519 Truck driving schools	Р	Р	X	Р	<u>P</u>
6116	Other schools and instruction	С	С	Χ	Р	<u>C</u>
	611692 Automobile driving schools	Р	С	X	Р	<u>P</u>
6117	Educational Support Services	С	С	Χ	Р	<u>C</u>

	Tal	ole 40.230	.085-1. Uses					II DII D
2012 No	orth Ame	rican Indu (NA	strial Classification System ICS)	IL	IH	IR	ВР	IL-RILB Overlay
62 Health	Care and	Social Assi	stance					
621	Ambulat	ory health	care services	Р	Χ	Χ	Р	<u>P</u>
	6215	Medical	Medical and diagnostic laboratories			Χ	Р	<u>P</u>
	6216	Home he	ealth care services	Р	Χ	Х	P	<u>P</u>
	6219	Other an	nbulatory health care services	Р	Χ	Х	P	<u>P</u>
	62191	Ambulan	ce Services	Р	Р	Р	Р	<u>P</u>
622	Hospitals	5		С	Χ	Х	P	<u>C</u>
623	Nursing a	and reside	ntial care facilities	Χ	X	Χ	Р	<u>X</u>
	6232		Residential mental retardation, mental health, and substance abuse facilities			х	С	X
624	Social as	sistance		Χ	Χ	Х	Р	<u>X</u>
	6244	Child day	care services	P^1	P^1	P^1	P	<u>P</u> ¹
71 Arts, er	ntertainm	ent, and re	ecreation	P^1	X	Х	P	<u>P</u> ¹
	7112	Spectato	r sports	С	X	Χ	С	<u>C</u>
		71391	Golf courses and country clubs	Х	X	Х	Х	X
		71392	Skiing facilities	Χ	Χ	Χ	Χ	X
		71393	Marinas	Р	X	Χ	Χ	<u>P</u>
		71394	Fitness and recreational sports centers	P^1	P^1	P^1	P^1	<u>P</u> ¹
		71399	All other amusement and recreation industries	P^1	X	Х	P^1	<u>P</u> ¹
72 Accomi	modations	s and food	services					
721	Accomm	odation		Χ	X	Х	Р	X
722	Food ser	vices and o	drinking places	P^1	P^1	P^1	P^1	<u>P</u> ¹
	7223	Special fo	ood services	Р	Р	Р	Р	<u>P</u>

Tal	ble 40.230	0.085-1. Uses					и вив
2012 North Ame		sstrial Classification System NCS)	IL	IH	IR	BP	IL-RILB Overlay
81 Other Services (E	Except Pub	olic Administration)					
811 Repair a	nd mainte	nance	P^3	P^3	P^3	P^3	<u>P</u> ³
8111	Automo	tive repair and maintenance	P^3	P^3	P^3	С	<u>P</u> ³
8113	Commercial and industrial machinery and equipment (except automotive and electronic repair and maintenance)					С	<u>P³</u>
812 Personal	and laun	dry services	P^1	Х	Х	P^1	<u>P</u> ¹
	81221	Funeral homes and funeral services	Х	X	Х	Р	<u>X</u>
	81222	Cemeteries and crematories	С	С	С	С	<u>C</u>
8123	Dry clea	ning and laundry services	P^1	Х	Х	P^1	<u>P</u> ¹
	81233	Linen and uniform supply	Р	Р	Х	Р	<u>P</u>
	81291	Pet care (except veterinary) services	P^1	X	X	P^1	<u>P</u> ¹
	s, grant m rganizatio	aking, civic, professional, and ns	X	X	X	С	<u>X</u>
92 Public Administra	ation		Р	Χ	Χ	Р	<u>P</u>
	Correcti	onal institutions					
92214	f	ionsultant Note: Maintain ocus on private employment pportunities.	С	С	X	X	X
G. Other uses not lis	sted as NA	ICS codes					
Service stations for facilities	Service stations for vehicle fleets, including cardlock					Р	<u>P</u>
2. Personal property storage	y storage i	ncluding outdoor RV and boat	Р	X	X	X	<u>P</u>
3. Accessory uses							
a. Administrativ activities and fa		onal, and other related	P^2	P^2	P^2	P^2	<u>P</u> ²

Table 40.230.085-1. Uses					
2012 North American Industrial Classification System (NAICS)	IL	IH	IR	ВР	IL-RILB Overlay
b. Caretaker, security or manager residence when incorporated as an integral part of a permitted use	P^2	P^2	P^2	P^2	<u>P</u> ²
c. Off-site hazardous waste treatment and storage facilities (subject to RCW 70.105.210)	P^2	P^2	P^2	P^2	<u>P</u> ²
4. Other Uses					
a. Parks, trails and related uses	P^2	P^2	P^2	P^2	<u>P</u> ²
b. Existing residential uses without any increase in density, including accessory uses and structures normal to a residential environment. Replacement of such structures requires county approval prior to the removal of the existing structure(s) and is subject to the limits regarding the replacement.	Р	Р	Р	Р	<u>P</u>
c. Legally existing commercial and industrial use structures	Р	Р	Р	Р	<u>P</u>
d. Public facilities for the support of construction projects and agency operations, including offices for employees of the facility	Р	Р	Р	Р	<u>P</u>
e. Electric vehicle infrastructure	Р	Р	Р	Р	<u>P</u>
f. Coffee and food stands two hundred (200) square feet or less	P ⁸	P ⁸	P ⁸	P ⁸	<u>P</u> ⁸
g. Agricultural stands and markets	P^9	P^9	P^9	P^9	<u>P</u> ⁹
h. Medical marijuana collective gardens	Х	Х	Χ	Х	X
i. Marijuana-related facilities	Х	Х	Х	Х	<u>X</u>

Consultant Note: Table Note 1 already addresses RCW 36.70A.367, which says:

(3)(g) A major industrial development is used primarily by industrial and manufacturing businesses, and that the gross floor area of all commercial and service buildings or facilities locating within the major industrial development does not exceed ten percent of the total gross floor area of buildings or facilities in the development. The intent of this provision for commercial or service use is to meet the needs of employees, clients, customers, vendors, and others having business at the industrial site, to attract and retain a quality workforce, and to further other public objectives, such as trip reduction. These uses may not be promoted to attract additional clientele from the surrounding area. Commercial and service businesses must be established concurrently with or subsequent to the industrial or manufacturing businesses;

¹ These uses shall be limited to a maximum of ten percent (10%) of the gross floor area of all buildings within the development site. These uses are intended to serve and support the needs of employees, clients, customers, vendors, and others having business at the industrial site, to allow limited retail sales of products manufactured on site, to attract and retain a quality workforce, and to further other public objectives such as trip reduction.

(Amended: Ord. 2013-07-08; Ord. 2014-01-08; Ord. 2014-05-07; Ord. 2014-11-02)

- D. Development Standards. Development standards for employment zoning districts are as follows:
 - 1. All districts.
 - a. New lots, structures and additions to structures subject to this section shall comply with the applicable standards for lots, building height, setbacks and landscaping in Table 40.230.085-2, subject to the provisions of Chapter 40.200 and Section 40.550.020. Site plan review is required for all new development and modifications to existing permitted development unless expressly exempted by this title (see Section 40.520.040).

Table 40.230.085-2. Lot Standards, Setbacks, Lot Coverage and Building Height Requirements

Subject	Zone					
	IL	IH	IR	ВР	<u>IL-RILB</u> <u>Overlay</u>	
Minimum area of new zoning district	None	None	None	5 acres ⁴	<u>100</u>	
Maximum area of new zoning district	None	None	None	None	<u>None</u>	
Minimum lot area	None	None	None	5 acres ⁴	<u>50</u>	
Minimum lot width	None	None	None	None	<u>None</u>	
Maximum building height ⁶	100 feet ²	100 feet ²	100 feet ^{2, 3}	100 feet ²	<u>100 feet²</u>	
Minimum building setback						

² Permitted only in association with a permitted use.

³ The repair and maintenance subsector does not include all establishments that do repair and maintenance. For example, a substantial amount of repair is done by establishments that also manufacture machinery, equipment and other goods. These establishments are included in Sector 31-33 Manufacturing Uses. Repair of transportation equipment is often provided by or based at transportation facilities, such as airports and seaports, and these activities are included in Sector 48-49 Transportation and Warehousing. Excluded from this subsector are establishments primarily engaged in rebuilding or remanufacturing machinery and equipment. These are classified in Sector 31-33, Manufacturing Uses. Also excluded are retail establishments that provide after-sale services and repair. These are classified in Sector 44-45, Retail trade.

⁴ Subject to the provisions of Section 40.250.022, Surface Mining Overlay District.

⁵ Businesses that are actively working on construction projects and not just coordinating with other contractors. Uses include the storage of materials for use on construction projects, trucks, and other equipment, and shall not be a purely office use. These uses shall not include professional offices such as engineers, planners or architects that support land development and subdivision projects.

⁶ Subject to the provisions of Section <u>40.260.200</u>.

⁷ See Table 40.260.250-1.

⁸ Subject to the provisions of Section <u>40.260.055</u>.

⁹ Subject to the provisions of Section 40.260.025.

Front/street side	20 feet	20 feet	20 feet	20 feet	<u>20 feet</u>			
Side (interior)	0 feet	0 feet	0 feet	0/20 feet ⁵	<u>0/100 feet⁷</u>			
Rear	0 feet	0 feet	0 feet	0/20 feet ⁵	<u>0/100 feet⁷</u>			
Maximum lot coverage	Maximum determined by compliance with screening and buffering standards contained in Chapter 40.320, Table 40.320.010-1, the Stormwater and Erosion Control Ordinance (Chapter 40.385), and all other applicable standards.							
Minimum site landscaped area ¹	10 percent	0 percent	0 percent	15 percent	10 percent			

¹ Additional setbacks and/or landscape requirements may apply, particularly abutting residential uses or zones. See Sections 40.230.085(E) and (F) and40.320.010.

7 100 feet required on perimeter of RILB comprehensive plan designation and implementing zone. On interior lot lines 0 feet applies.

Consultant note: 100 foot perimeter setback with landscaping has been "built into" the preliminary conceptual master plan.

(Amended: Ord. 2014-01-08)

- b. Site plan review pursuant to Section <u>40.520.040</u> is required for all new development and modifications to existing permitted development unless expressly exempted by this title.
- c. Freestanding commercial retail buildings are permitted with the exception of drivethrough retail businesses. Freestanding commercial retail buildings shall not exceed ten thousand (10,000) square feet. Where commercial retail uses are approved, a note shall be placed on the final site plan indicating the cumulative amount of the commercial retail areas that have been approved and the residual amount that remains available for use.
- d. Signs. Signs shall be permitted according to the provisions of Chapter 40.310.
- e. Off-Street Parking and Loading. Off-street parking and loading shall be provided as required in Chapter 40.340.
- f. Landscaping. Landscaping and buffers shall be provided as required in Table 40.230.085-2 and Chapter 40.320.
- 2. Additional Development Standards for the Railroad Industrial District.
 - a. The perimeter around railroad industrial parks shall be landscaped to an L5 or L3 standard except along the rail line. In determining which standard applies, the responsible official will consider the potential impacts, such as noise and visual impacts to neighboring properties. Generally, greater impacts trigger the L5 standard and lesser impacts trigger the L3 standard.

² Excluding unique architectural features such as towers, cupolas and peaked roofs. No height limitation for accessory towers.

³ Building height is limited to sixty (60) feet for parcels on the perimeter of the district or on parcels adjacent to residential districts. Buildings on perimeter parcels may be up to one hundred (100) feet in height if the setback is increased to the building height.

⁴ New parcels smaller than five (5) acres are not permitted unless consistent with a site plan approval.

⁵ Twenty (20) feet when abutting residentially zoned property.

⁶ For buildings exceeding thirty-six (36) feet in height, the building setback shall be equal to the height of the building, up to a maximum setback of fifty (50) feet.

- b. The performance standards of Section 40.230.085(E) shall be met at the park perimeter.
- c. No tracks are allowed in public roadways except at at-grade crossings.
- d. At-grade crossings shall be minimized to the greatest extent practicable.
- e. Applicants for development in this zoning district shall submit a rail use plan showing where they could build a spur track that will connect with the main line. A rail use plan does not apply if an applicant can show there is an existing track or spur. Development shall not preclude the extension of any spur track.
- 3. Additional Development Standards for the Business Park District.
 - a. Uses in Setbacks. No service road, spur track, hard stand, or outside storage area shall be permitted within required setbacks adjoining residential districts.
 - b. Setbacks. No minimum setback is required where side or rear lot lines abut a railroad right-of-way or spur track.
 - c. Fences. Fencing is permitted outside of a boundary line where it is necessary to protect property of the industry or the business concerned. No sight-obscuring fence shall be constructed abutting a major arterial or other public right-of-way in excess of four (4) feet in height within the perimeter setbacks. Any chain link or other wire fencing must be screened with green growing plant materials or contain slats.
 - d. Site Landscaping and Design Plan. In addition to site plan requirements, the following requirements shall apply:
 - (1) Blank walls are discouraged next to residential zones. If a blank wall is adjacent to residential zones, the applicant shall provide and maintain a vegetative buffer at least eleven (11) feet high that creates a varied appearance to the blank wall. Other features such as false or display windows, artwork, and varied building materials are acceptable.
 - (2) Parking areas adjacent to rights-of-way shall be physically separated from the rights-of-way by landscaping or other features to a height of three (3) feet. A combination of walls, berms and landscape materials is preferred. Sidewalks may be placed within this landscaping if the street is defined as a collector or arterial with a speed limit of thirty-five (35) mph or above, in order to separate the pedestrian from heavy or high speed traffic on adjacent roads.
 - (3) If a development is located within two hundred fifty (250) feet of an existing or proposed transit stop, the applicant shall work with the transit agency in locating a transit stop and shelter as close as possible to the main building entrance.
 - (4) Parking island locations may be designed to facilitate on-site truck maneuvering.
 - (5) Required setback areas adjacent to streets and abutting a residential district shall be continuously maintained in lawn or live groundcover. Allowed uses in these areas are bikeways, pedestrian paths and stormwater facilities.
 - (6) A minimum fifteen percent (15%) of the site shall be landscaped. Vegetated stormwater treatment facilities and pedestrian plazas may be used to satisfy this requirement. To qualify as a pedestrian plaza, the plaza must:
 - (a) Have a minimum width and depth of ten (10) feet and a minimum size of six hundred fifty (650) square feet; and
 - (b) Have a minimum of eighty percent (80%) of the area paved in a decorative paver or textured, colored concrete. Asphalt is prohibited as a paver in pedestrian plazas.
 - (7) Structures should be clustered on site to maximize open space within the development.
 - (8) When security fencing is required it shall be a combination of solid wall, wrought iron, dense hedges or other similar treatment. Long expanses of fences or

walls shall be interspersed with trees or hedges at least every fifty (50) feet for a distance of at least five (5) feet to break up the appearance of the wall.

- e. Pedestrian Access Plan. An on-site pedestrian circulation system must be provided which connects the street to the public entrances of the structure(s) on site.
 - (1) The circulation system shall be hard surfaced and be at least five (5) feet wide.
 - (2) Where the system crosses driveways, parking, and/or loading areas, the system must be clearly identifiable through the use of elevation changes, speed bumps, varied paving materials or other similar methods approved by the reviewing authority and in compliance with the Americans with Disabilities Act (ADA).
 - (3) The pedestrian circulation system and parking areas must be adequately lighted so that parking areas can be used safely when natural light is not present.
 - (4) The pedestrian system must connect the site to adjacent streets and transit stops. The pedestrian system must also connect on-site public open space or parks, commercial, office and institutional developments to adjacent like uses and developments for all buildings set back forty-five (45) feet or farther from the street lot line when existing development does not preclude such connection. Development patterns must not preclude eventual site-to-site connections, even if an adjoining site is not planned for development at the time of the applicant's development.
- f. Commercial Retail Bonus. Additional floor area beyond ten percent (10%) of the total may be devoted to commercial uses if the following conditions are met. Commercial and service bonuses are expressed as a percentage of total floor area of the development or building, up to a maximum of twenty percent (20%).
 - (1) All required parking is contained within the building or parking structure associated with the development: two and one-half percent (2.5%) bonus for each building served by the qualifying parking structure.
 - (2) The building is oriented such that access to a transit stop is available within one-half mile: two and one-half percent (2.5%) bonus.
 - (3) Child care facilities are provided within the development: two and one-half percent (2.5%) bonus.
 - (4) Any six (6) of the following enhanced pedestrian spaces and amenities are provided: plazas, arcades, galleries, courtyards, outdoor cafes, widened sidewalks (more than six (6) feet wide outside of public right-of-way), benches, shelters, street furniture, public art or kiosks: two and one-half percent (2.5%) bonus.

Consultant Note: Addresses requirements of CCC 40.520.075 and RCW 36.70A.367

- 4. Additional Development Standards for the IL-RILB District:
 - a. Use and Dimensional Standards:
 - (1) Permitted, accessory and conditional uses and uses permitted with administrative review: See CCC 40.230.085.C.
 - (2) Floor area ratios: See Table 40.230.085-2 Determined by height, setbacks, and landscape standards.
 - (3) Maximum building heights: See Table 40.230.085-2.
 - (4) Maximum lot coverage (building and impermeable surface): See Table 40.230.085-2.

 Determined by setbacks, landscaping, and stormwater standards.
 - (5) Setbacks: See Table 40.230.085-2.
 - (6) Minimum spacing between buildings: Consistent with International Building Code at CCC 14.01 Adoption of Building Safety Codes and CCC Chapter 14.05 Clark County Revisions to International Building Code.
 - b. Site Design:

- (1) Circulation/access to and within each lot and/or area: Shall be compatible with the RILB Master Concept Plan.
 - (a) Joint Access. Tenants may design and utilize joint accesses, where feasible, for adjacent sites within the RILB in order to minimize the total number of driveways.
 - (b) The responsible official shall review proposed joint accesses between parcels.

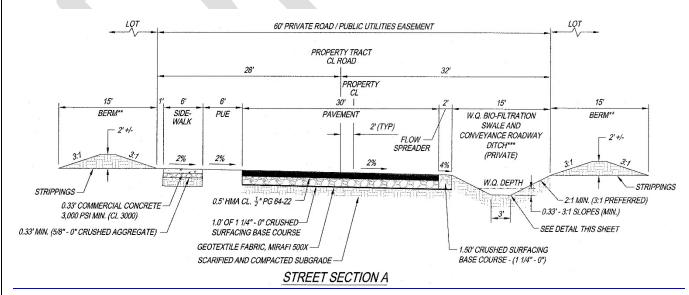
 If the responsible official finds that all other applicable access and circulation standards are met, he or she may approve the proposed joint access.
 - (c) Reciprocal Access Agreement. The applicant shall submit to Clark County a reciprocal access agreement or other legal covenant running with the land to formalize the joint access prior to commencement of construction. The agreement must be signed by all affected property owners or tenants, shall be notarized, and shall be recorded with the Clark County Auditor prior to construction.

(2) Street Standards:

- (a) Streets shall meet the provisions of CCC 40.350.030.
- (b) Private streets shall be designed and constructed to be compatible with the rural character of the RILB and surroundings by integrating low impact development, landscaping, and water quality treatment measures. Private roads shall be consistent with Figures 4.230.085-A and B that provide two options for road design addressing stormwater quality unless the responsible official requires the standard private road design or an alternative application of the County's stormwater manual that meet the intent of this development standard.

Consultant Note: The benefit of this type of road design is that it is more rural in nature and would be more compatible with the rural nature of an industrial park. This type of road section also addresses the concept of a regional storm solution. The storm drainage from the private roads would be captured and conveyed to detention areas as depicted in the concept plan. Basically the storm system would look and feel more like a natural system.

Figure 4.230.085-A. Street Section A: Water Quality Bio-Filtration Swale with Private Road Section



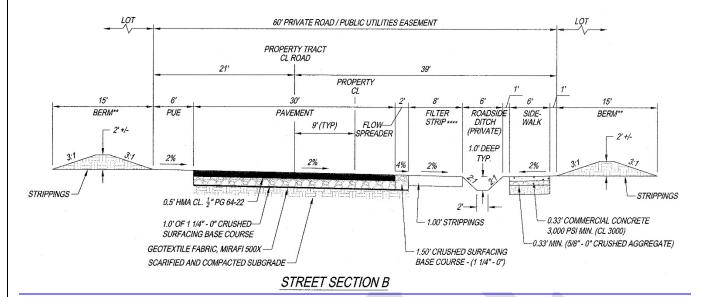


Figure 4.230.085-B. Street Section B: Water Quality Filter Strip with Private Road Section

- (3) Parking Requirements: See CCC 40.340 Parking, Loading and Circulation.
- (4) Non-motorized Circulation and Handicapped Accessibility: Provide consistency with CCC 40.350.010 Pedestrian/Bicycle Circulation Standards.
- (5) Transportation demand management programs shall be implemented consistent with CCC Chapter 5.50 Commute Reduction.

Consultant Note: Standard (6) – Similar to language allowed to reduce traffic impact fees in MXD districts, see Table 40.230.020-2. Incentives. Route 7 goes along SR 503: http://www.c-tran.com/images/Maps/C-TRAN_System_Map_for_Web_2015-05_Printable.pdf

- (6) Transit-oriented site planning: Site plans implemented consistent with the RILB Master Concept Plan shall identify the location of on-site sheltered bus-stops (with current or planned service) or a sheltered bus stop within 1/4-mile of site with adequate walkways if approved by C-TRAN.
- (7) Signage: See CCC 40.310 Signs.
- (8) Landscaping requirements: Landscaping shall be consistent with standards contained in CCC Chapter 40.320 and the following standards. In the case of conflict, the following standards shall control.
 - (a) Opaque Screen. An opaque screen shall be installed in the 100 foot perimeter setback of the RILB. This screen is opaque from the ground to a height that is equal to or greater than the adjacent building roof and mechanical equipment of 100' depth. This screen may be composed of a combination of landscaped earth berm, planted vegetation, fencing or existing vegetation. Compliance of planted vegetative screens or natural vegetation will be evaluated on the basis on the average mature height and density of foliate of the subjected species, or field observation of the existing vegetation. The opaque portion of the screen must be opaque in all seasons of the year. At maturity, the portion of the intermittent visual obstructions should not contain any completely unobstructed openings more than 10' wide. The portion of intermittent visual obstructions may contain deciduous plants. Suggested planting patterns should be naturalized and use native plants suited to the area.
 - (b) Evergreen Trees. At least one row of evergreen trees shall be planted, minimum eight feet in height and 10 feet maximum separation at time of

- planting. Permitted evergreen tree species are those with the ability to develop a minimum branching width of eight feet within five years. Multiple tree species shall be integrated into the buffer design to promote long-term health and provide visual interest.
- (c) Deciduous Trees. Projects shall incorporate deciduous trees (vine maples are a desirable example) into the buffer to add seasonal variety and interest.

 Deciduous trees shall have a caliper of at least one inch at the time of planting.
- (d) Shrubs shall be planted at a rate of one shrub per 20 square feet of landscaped area. At least 50 percent of the shrubs shall be evergreen. At least 25 percent of the shrubs should be deciduous to provide seasonal interest. Shrubs shall be at least 16 inches tall at planting and have a mature height between three and four feet.
- (e) Ground cover shall be planted and spaced to result in total coverage of the required landscape area within three years as follows:
 - (i) Four inch pots at 18 inches on center.
 - (ii) One-gallon or greater sized containers at 24 inches on center.
- (f) New landscaping materials shall consist of drought-tolerant species that are native to the coastal region of the Pacific Northwest or noninvasive naturalized species that have adapted to the climatic conditions of the coastal region of the Pacific Northwest.
- (g) Maintenance. A two-year performance bond, irrevocable letter of credit, or assignment of cash deposit shall be posted.
- (9) Open Space: Demonstrate consistency with the coordinated open space, wetlands, stormwater and landscaping elements of the RILB Master Concept Plan.
- (10) Agriculture is allowed onsite per the permitted uses of the IL-RILB Overlay. Provision is made for compatibility with agricultural activities on abutting agricultural lands of long-term commercial significance via perimeter landscaped setbacks consistent with subsection (8) of this section, agricultural use allowances within onsite open space areas of the RILB Master Concept Plan, or other site-specific measures as determined through State Environmental Policy Act review if there are possible significant adverse impacts.

C. Environmental Quality:

- (1) Air Quality: Emissions shall not exceed Southwest Clean Air Agency Regulations.
- (2) Water Quality: Stormwater quantity and quality shall be managed consistent with CCC Chapters 13.26A and 40.385. Implementing site plans shall document consistency with the regional stormwater concept included with the RILB Master Concept Plan.
- (3) Development shall be consistent with critical areas regulations:
 - (a) Chapter 40.410 Critical Aquifer Recharge Areas (CARAs)
 - (b) Chapter 40.420 Flood Hazard Areas
 - (c) Chapter 40.430 Geologic Hazard Areas
 - (d) Chapter 40.440 Habitat Conservation
 - (e) Chapter 40.450 Wetland Protection

D. Infrastructure:

(1) Site plans implementing the RILB Master Concept Plan shall assure that all new infrastructure is provided for, directly or by interlocal agreement, and documented to the satisfaction of the responsible official.

- (2) The applicant shall extend road and utility improvements to and within the rural industrial site consistent with the RILB Master Concept Plan and service provider requirements.
 - (a) The applicant shall be responsible for all costs of new infrastructure; provided, however, this requirement does not preclude use of government programs that fund portions of infrastructure to facilitate economic development and needed community facilities. A latecomer's agreement may be approved where an applicant installs improvements that will serve future phases or adjacent development. The applicant shall pay applicable impact fees or system development charges for system improvements supporting the development.
 - (b) Appropriate provisions for right-of-way dedication and right-of-way improvements adjacent to the master planned industrial development shall be made, including street paving, and sidewalks, curb, gutter, and street lighting. Improvements shall be installed prior to issuance of a building permit for any development in the rural industrial development, unless an appropriate bond or instrument acceptable to the County is provided to guarantee installation of improvements.
 - (c) Power and Water Supply: Shall demonstrate adequate and available water to serve each phase of the development as specified by Clark Public Utilities.
 - (d) Sewage Disposal: Shall demonstrate adequate sewage disposal to serve each phase of the development as specified by the Clark Regional Wastewater District.
 - (e) All utilities, including irrigation, domestic water and sewer, electrical distribution, telecommunication, and other necessary services, shall be installed prior to or in conjunction with construction of permitted buildings in the rural industrial development.
 - (f) The internal water system shall include fire hydrants and fire flow pressure consistent with Fire District requirements.
 - (g) Concurrency requirements shall be met as provided in CCC 40.350.020 Transportation Concurrency Management System.
- (3) Urban governmental services may be provided to this major industrial development so long as such services are not connected to uses in nonurban areas unless such connections are consistent with state law and the Clark County comprehensive plan and have been approved by Clark County.
- (4) Consistent with existing local, state, and federal laws, water and natural gas pipelines and electric power lines and facilities, and railroad tracks may cross nonurban areas to serve this specific major industrial development.
- E. Protection of Non-Urban Lands. The following measures assure the protection of such lands from urban growth:
 - (a) The rural industrial development is consistent with the uses authorized in RCW 36.70A.367.
 - (b) Urban governmental services shall not be extended to uses outside the boundaries of this specific rural industrial development (except where such services must extend through the rural or resource areas between this rural industrial development and another urban growth area) unless such extensions are consistent with state law and the Clark County comprehensive plan and have been approved by Clark County.
 - (c) No boundary change to this rural industrial development site shall be made without an amendment to the comprehensive plan land use map consistent with the requirements of RCW 36.70A.367 and the Clark County Code.

- E. Performance Standards. No land or structure shall be used or occupied within employment districts unless there is continuing compliance with the following minimum performance standards:
 - 1. Maximum permissible noise levels shall be as determined by Chapter <u>173-60</u> WAC, as amended, and applicable provisions of Subtitle 40.3.
 - 2. Venting Standards. The venting of odors, vapors, smoke, cinders, dust, gas, and fumes shall be directed away from residential uses within fifty (50) feet of the vent.
 - 3. Major Odor Sources.
 - a. When an application is made for a use which is determined to be a major odor source, the applicant shall demonstrate that:
 - (1) The odor abatement for the project shall comply with the best available control technology for odor control; and
 - (2) The emissions will not exceed SWCAA General Regulations.
 - b. Uses which involve the following odor-emitting processes or activities shall be considered major odor sources:
 - (1) Lithographic, rotogravure or flexographic printing;
 - (2) Film burning;
 - (3) Fiberglassing;
 - (4) Selling of gasoline and/or storage of gasoline in tanks larger than two hundred sixty (260) gallons;
 - (5) Handling of heated tars and asphalts;
 - (6) Incinerating (commercial);
 - (7) Metal plating;
 - (8) Tire buffing;
 - (9) Vapor degreasing;
 - (10) Wire reclamation;
 - (11) Use of boilers (greater than one hundred six (106) British Thermal Units per hour, ten thousand (10,000) pounds steam per hour, or thirty (30) boiler horsepower);
 - (12) Other uses creating similar odor impacts;
 - (13) Uses which employ the following processes shall be considered major odor sources, except when the entire activity is conducted as part of a retail sales and service use:
 - (a) Cooking of grains;
 - (b) Smoking of food or food products:
 - (c) Fish or fishmeal processing;
 - (d) Coffee or nut roasting;
 - (e) Deep-fat frying;
 - (f) Dry cleaning;
 - (g) Animal food processing;
 - (h) Other uses creating odors offensive to a person of ordinary sensitivity at any point along a boundary line of the property on which a use or structure is located.

- 4. Light and Glare Standards.
 - a. Except for exterior lighting, operations producing heat and glare shall be conducted entirely within an enclosed building.
 - b. Exterior lighting shall be shielded and directed away from lots in adjacent uses.
 - Interior lighting in parking structures shall be shielded, to minimize nighttime glare affecting lots in adjacent uses.
 - d. When nonconforming exterior lighting is replaced, new lighting shall conform to the requirements of this section.
 - e. Glare diagrams which clearly identify potential adverse glare impacts on any residential zone and on arterials shall be required when:
 - (1) Any structure is proposed to have facades of reflective coated glass or other highly reflective material, and/or a new structure or expansion of an existing structure greater than sixty-five (65) feet in height is proposed to have more than thirty percent (30%) of the facades comprised of clear or tinted glass;
 - (2) The facade(s) surfaced or comprised of such materials either:
 - (a) Are oriented towards and are less than two hundred (200) feet from any residential zone; and/or
 - (b) Are oriented towards and are less than four hundred (400) feet from a major arterial with more than fifteen thousand (15,000) vehicle trips per day.
 - f. When glare diagrams are required, the responsible official may require modification of the plans to mitigate adverse impacts, using methods including but not limited to the following:
 - (1) Minimizing the percentage of exterior facade that is composed of glass;
 - (2) Using exterior glass of low reflectance;
 - (3) Tilting glass areas to prevent glare which could affect arterials, pedestrians or surrounding structures;
 - (4) Alternating glass and nonglass materials on the exterior facade; and
 - (5) Changing the orientation of the structure.
- 5. Outdoor Storage Standards.
 - a. All storage areas (including but not limited to areas used to store raw materials, finished and partially finished products and wastes) shall be screened from public rights-of-way to the L3 standard.
 - b. Outdoor storage is prohibited:
 - In floodways;
 - (2) On slopes greater than fifteen percent (15%);
 - (3) In parking stalls required by Chapter 40.340;
 - (4) In areas where outdoor storage or display causes traffic or pedestrian circulation problems as determined by the responsible official or where a minimum five (5) foot wide walkway does not remain clear and free of obstructions;
 - (5) If any materials would likely attract animals, birds or vermin; and
 - (6) In fire lanes.
 - c. The applicant shall demonstrate that both outdoor storage and the screening for outdoor storage are in the appropriate locations on the site to minimize impacts, given the operational practices of the facility.

- 6. Vibration. Site generated ground vibrations shall not be perceptible by a person of ordinary sensitivity without instruments, at any point of any boundary line of the property. Vibrations from temporary construction activities and vehicles that leave the property (such as trucks, trains, airplanes and helicopters) are excluded.
- 7. Electromagnetic Interference. Electric fields and magnetic fields shall not be created that adversely affect the normal operation of equipment or instruments or normal radio, telephone, or television reception from off the premises where the activity is conducted. This section does not apply to telecommunication facilities which are regulated by the Federal Communications Commission under the Federal Telecommunication Act of 1996 or its successor.

40.520.075 Rural Industrial Development Master Plan

A. Purpose.

The master planning standards in this section are intended to:

- 1. Promote coordinated and cohesive site planning and design of rural industrial development sites that will develop over an extended period of time;
- 2. Provide a means of streamlining and consolidating development review processes, lessening the scope of piecemeal review as individual developments occur;
- 3. Provide a level of predictability to project applicants, the county and the community at large regarding the nature and type of development which will occur in the future; and
- 4. Through flexibility of standards and consolidation of reviews, promote and facilitate quality development in an integrated, cohesive manner providing for functional, design and other linkages between, and consistency among, a mix of individual uses and structures.

B. Applicability.

This chapter applies to rural industrial sites and land banks established pursuant to RCW 36.70A.365 or 36.70A.367 and Section 40.560.010(J). Such sites are to be a minimum of one hundred (100) acres in size and zoned light industrial (IL) with a IL-RILB Overlay.

C. Approval Process.

- 1. A master plan prepared for a rural industrial site or land bank will be processed as part of the application for the land bank pursuant to Section40.560.010(J).
- 2. The master planning review is intended to provide a means of consolidating various reviews into a single master plan application and review, such that development subsequent to an approved master plan can be processed through site plan review.
- 3. Master plan review and subsequent site plan review shall serve to integrate the following review processes:
 - a. Conditional use review;
 - b. Responsible official review; and
 - c. Variance.
- 4. Upon approval by the reviewing authority, the master plan shall remain in force unless amended through Section 40.520.060, Post-Decision Review. All development in the master plan area shall thereafter comply with the master plan requirements and standards included or referenced therein. Provisions of this subsection may be implemented through this section, incorporating Sections 501 through 506 of Chapter 347, Laws of 1995.
- 5. All post-decision reviews of master plans are Type I reviews.

D. Approval Criteria.

 In approving the master plan, site plans subsequent to master plan approval, or amendments to the master plan, the review authority shall make a finding that the following approval criteria are met:

a. General goals:

- (1) Achievement of the goals and objectives of the community framework plan and the comprehensive plan;
- (2) Enhancement of economic vitality, particularly opportunities for high wage employment;
- (3) Efficient provisions and use of public facilities and services;
- (4) Plan sufficient infrastructure to meet concurrency needs; and
- (5) Goals provided in the purpose statements of the applicable zoning district.

b. Specific conditions:

- (1) The master plan contains adequate provisions for ensuring that the original visions and goals as stated in the master plan will be implemented;
- (2) The site of the proposed master plan is adequate in size and shape to accommodate the proposed uses and all yards, spaces, walls and fences, parking, loading, landscaping, and other features as required by this title, and to ensure that said use will have no significant detrimental impacts on neighboring land uses and the surrounding area;
- (3) The site for the proposed uses relates to streets and highways that are or will be adequate in width and pavement type to carry the quantity and kind of traffic generated by the proposed uses;
- (4) Adequate public utilities are or will be available to serve the proposed project;
- (5) The establishment, maintenance, and/or conduct of the use for which the development plan review is sought will not, under the circumstances of the particular case, be detrimental to the health, safety, or welfare of persons residing or working in the neighborhood of such use and will not, under the circumstances of the particular case, be detrimental to the public welfare, injurious to property or improvements in said neighborhood; nor shall the use be inconsistent with the character of the neighborhood or contrary to its orderly development;
- (6) The proposed master plan facilitates quality development in an integrated manner which provides for a functional and design interrelation of uses and/or structures:
- (7) The master plan meets all submittal requirements of this section, and material submitted provides sufficient detail to enable review for compliance;
- (8) All areas of the master plan site to be developed with commercial uses shall be so delineated on the master plan. Commercially delineated areas proposed within industrially zoned areas of the master plan site shall account for no more than ten percent (10%) of the total area.
- 2. The review authority may impose conditions as necessary to satisfy the requirements of this section.
- 3. The applicant may choose one (1) of two (2) options for environmental review:
 - a. Environmental review for build-out of the master plan. Projects included in the environmental review of the master plan shall not require additional environmental review; or
 - b. Environmental review of the conceptual master plan followed by project-specific environmental review to be completed at the time of individual project development. This option includes situations where the conceptual SEPA review for the master plan is completed concurrently with project-specific SEPA review on a first phase. The scope of a narrower review of project proposals may be based on relevant similarities, such as common timing, impacts, implementation or subject matter (per WAC 197-11-060(3)).
- E. Site Plan Review Process Under an Approved Master Plan.

Development proposals submitted pursuant to an approved master plan shall be reviewed under Section <u>40.520.040</u>, subject to a demonstration of consistency with the approved master plan and applicable conditions of master plan approval. Such development proposals do not require a public hearing on a project-specific basis so long as the original master plan is followed. The review authority may impose conditions of approval for such site plan proposal as necessary to ensure compliance with master plan approval criteria or conditions.

- F. Development Standards, Covenants, and Guidelines.
 - 1. The applicant has two (2) options in establishing development standards to control development in the master plan area:
 - a. Incorporate the development standards as adopted by the ordinance codified in this section; or
 - b. Propose new development standards (which may incorporate some of the standards in this section). Development standards that differ from the existing land use code requirements will be reviewed as part of master plan review.
 - 2. Development standards-shall address: See CCC 40.230.085.
 - Permitted, accessory and conditional uses and uses permitted with administrative review;
 - b. Floor area ratios for office, commercial and industrial development, where permitted;
 - c. Maximum building heights;
 - d. Maximum lot coverage (building and impermeable surface);
 - e. Setbacks;
 - f. Minimum spacing between buildings;
 - g. Circulation/access to and within each lot and/or area;
 - h. Landscaping requirements (minimum landscaped area);
 - i. Open space;
 - j. Parking requirements (location, design, amount);
 - k. Street standards;
 - I. Signage; and
 - m. Handicapped accessibility.
 - 3. Covenants, Conditions and Restrictions. Notwithstanding any other provision in this section, the review authority may enter into developer agreements pursuant to RCW <u>36.70B.170</u> through <u>36.70B.210</u>. The board may also declare the master plan a planned action pursuant to RCW43.21C.031.
 - a. Other site development restrictions, such as easements and covenants, not covered by the development standards or applicable ordinances may be incorporated into the master plan, in a section stipulating covenants, conditions and restrictions that run with the land;
 - b. Where separate ownership of lots within the master plan area may occur, to ensure consistency in development and protect the character of the development, the owners may be required, or may desire, to confer responsibility for maintaining common open space, communal recreational areas and facilities, private roads and landscaping to one (1) of the following:
 - (1) An association of owners that shall be created as an association of owners under the laws of the state and shall adopt and propose articles of incorporation or association and bylaws, and adopt and improve a declaration of covenants and restrictions on the common open space that is acceptable to the Prosecuting Attorney. Automatic membership in the association upon purchase of property and association fees shall be contained in covenants that run with the land. The

association must have the power to levy assessments. Nonpayment of association fees can become a lien on the property; or

- (2) Dedication to a public agency that agrees to maintain the common open space and any buildings, structures or other improvements which have been placed on it.
- 4. Other conditions which may be addressed in this section of the master plan document are agreements and assurances on the part of the applicant and on the part of the county with respect to future development. Other general provisions may be included in the final master plan: effective date, duration, cooperation and implementation, intent and remedies, periodic review, dispute resolution, assignment, relationship of parties, hold harmless, notices, severability and termination, time of essence, waiver, successors and assigns, governing state law, constructive notice and acceptance, processing fees.
- 5. The owner may choose to establish architectural design guidelines to promote consistency throughout the development. Administering the guidelines shall be the responsibility of the owner of the site or the association of owners. The guidelines may consist of, for example, roof pitches, building materials, window treatments, paving materials, and building articulation, etc.
- 6. The comprehensive plan map shall be amended to add the suffix "-mp" to the site at the time of approval of master plans approved under this chapter.

40.520.070 Master Planned Development

A. Purpose.

The master planning standards in this section are intended to:

- 1. Promote coordinated and cohesive site planning and design of large, primarily light industrial and mixed use sites that will occur over an extended period of time;
- 2. Promote coordinated and cohesive site planning and design of large, heavy industrial sites that will occur over an extended period of time;
- 3. Provide a means of streamlining and consolidating development review processes. For large sites, intensive and integrated master planning review may occur earlier within the development process, lessening the scope of piecemeal review later as individual developments occur;
- 4. Through consolidation of review processes, provide a level of predictability to project applicants, the county and the community at large regarding the nature and type of development which will occur in the future; and
- 5. Through flexibility of standards and consolidation of reviews, promote and facilitate quality development of larger sites in an integrated, cohesive manner providing for functional, design and other linkages between, and consistency among, a mix of individual uses and structures.

(Amended: Ord. 2012-12-14)

B. Applicability.

1. Light Industrial (IL) Zones.

Any development equal to or greater than fifty (50) contiguous acres in size shall be eligible to apply for approval of a master plan by the reviewing authority. A minimum of seventy-five percent (75%) of the area proposed for master planning shall be held under common ownership at the time of application. A minimum of eighty-five percent (85%) of the area proposed for master planning shall be zoned light industrial (IL), or a change in zoning requested to this effect, at the time of application. The master plan shall consist of both a concept plan which shows the location, distribution and phasing of land uses and related facilities and a development plan as each phase of the plan is developed.

2. Mixed Use (MX) Zone.

Any development with proposed phasing of uses shall submit a master plan. A minimum of seventy-five percent (75%) of the area proposed for master planning shall be held under

common ownership at the time of application. The master plan shall consist of both a concept plan which shows the location, distribution and phasing of land uses and related facilities and a development plan as each phase of the plan is developed.

3. Heavy Industrial (IH) Zone.

Any development equal to or greater than fifty (50) contiguous acres in size shall be eligible to apply for approval of a master plan by the reviewing authority. A minimum of seventy-five percent (75%) of the area proposed for master planning shall be held under common ownership at the time of application.

Rural Industrial Land Banks.

Rural industrial land banks established pursuant to RCW $\underline{36.70A.365}$ or $\underline{36.70A.365}$ are required to have a master plan that meets the requirements of Sections $\underline{40.560.010}$ (J) and 40.520.075.

(Amended: Ord. 2012-12-14; Ord. 2014-12-16)

C. Approval Process.

- 1. Applications for a master plan shall be reviewed using a Type II-A process as described in Section 40.510.025, unless:
 - a. Submitted with a subdivision, when it shall be reviewed using a Type III process; or
 - Submitted as part of a rural industrial land bank, when it shall be reviewed as a Type IV process.
- 2. The master planning review is intended to provide a means of consolidating various reviews into a single master plan application and review, such that development subsequent to an approved master plan can be processed through site plan review. The master plan ordinance is not intended to integrate proposed large-scale zone or comprehensive plan changes to commercial designations, or to facilitate development to that effect.
- 3. Master plan review and subsequent site plan review shall serve to integrate the following review processes:
 - a. Conditional use review;
 - b. Mixed use review;
 - c. Zone changes, consistent with the procedural ordinance, necessary to meet the applicability requirement of this section;
 - Responsible official review;
 - e. Variance.
- 4. Proposed comprehensive plan map changes increasing areas of commercial designations shall be processed separately under Section 40.560.010.
- 5. Upon approval by the reviewing authority and timely implementation as described in Section 40.520.070(H), the master plan shall remain in force unless amended through Section 40.520.060, Post-Decision Review. All development in the master plan area shall thereafter comply with the master plan requirements and standards included or referenced therein. Provisions of this subsection may be implemented through this section, incorporating Sections 501 through 506 of Chapter 347, Laws of 1995.
- 6. All post-decision reviews of master plans in MH zones are Type I reviews. Development sites within the master planned area may be reconfigured under post-decision review as necessary to attract uses as defined in Section 40.520.070(B)(3).

(Amended: Ord. 2010-08-06; Ord. 2014-12-16)

D. Approval Criteria.

In approving the master plan, site plans subsequent to master plan approval, or amendments to the master plan, the review authority shall make a finding that the following approval criteria are met:

- 1. All of the following general goals are met:
 - a. Achievement of the goals and objectives of the community framework plan and the comprehensive plan;
 - b. Enhancement of economic vitality, particularly opportunities for high wage employment;
 - c. Efficient provisions and use of public facilities and services;
 - d. Measures to reduce the number of automobile trips generated and to encourage alternative modes of transportation; and
 - e. Goals provided in the purpose statements of the applicable zoning district.
- 2. All of the following conditions exist:
 - a. The master plan contains adequate provisions for ensuring that the original visions and goals as stated in the master plan will be implemented;
 - b. The site of the proposed master plan is adequate in size and shape to accommodate the proposed uses and all yards, spaces, walls and fences, parking, loading, landscaping, and other features as required by this title, and to ensure that said use will have no significant detrimental impacts on neighboring land uses and the surrounding area;
 - c. The site for the proposed uses relates to streets and highways that are or will be adequate in width and pavement type to carry the quantity and kind of traffic generated by the proposed uses;
 - d. Adequate public utilities are or will be available to serve the proposed project;
 - e. The establishment, maintenance, and/or conduct of the use for which the development plan review is sought will not, under the circumstances of the particular case, be detrimental to the health, safety, morals, or welfare of persons residing or working in the neighborhood of such use and will not, under the circumstances of the particular case, be detrimental to the public welfare, injurious to property or improvements in said neighborhood; nor shall the use be inconsistent with the character of the neighborhood or contrary to its orderly development;
 - f. The proposed master plan facilitates quality development in an integrated manner which provides for a functional and design interrelation of uses and/or structures;
 - g. The master plan meets all submittal requirements of this section, and material submitted provides sufficient detail to enable review for compliance;
 - h. All areas of the master plan site to be developed with commercial uses shall be so delineated on the master plan.
 - (1) Light industrial (IL) zone: Commercially delineated areas proposed within industrially zoned areas of the master plan site shall account for no more than ten percent (10%) of the total area.
 - (2) Mixed use (MX) zone: Uses shall conform to the requirements of Section 40.230.020.
 - (3) Heavy industrial (IH) zone: Commercially delineated areas proposed within industrially zoned areas of the master plan site shall account for no more than ten percent (10%) of the total building square footage.
- 3. The review authority may impose conditions as necessary to satisfy the requirements of this section.
- 4. The applicant may choose one (1) of two (2) options for environmental review:
 - a. Environmental review for buildout of the master plan. Projects included in the environmental review of the master plan shall not require additional environmental review; or
 - b. Environmental review of the conceptual master plan followed by project-specific environmental review to be completed at the time of individual project development. This

option includes situations where the conceptual SEPA review for the master plan is completed concurrently with project-specific SEPA review on a first phase. The scope of a narrower review of project proposals may be based on relevant similarities, such as common timing, impacts, implementation or subject matter (per WAC 197-11-060(3)).

(Amended: Ord. 2012-12-14)

E. Site Plan Review Process Under an Approved Master Plan.

Development proposals submitted pursuant to an approved master plan shall be reviewed under Section <u>40.520.040</u>, subject to a demonstration of consistency with the approved master plan and applicable conditions of master plan approval. Such development proposals do not require a public hearing on a project-specific basis so long as the original master plan is followed. The review authority may impose conditions of approval for such site plan proposal as necessary to ensure compliance with master plan approval criteria or conditions.

- F. Development Standards, Covenants and Guidelines.
 - 1. Mixed use (MX) zoned lands shall comply with Section 40.230.020.
 - 2. Light industrial (IL) and heavy industrial (IH) zoned lands: The applicant has two (2) options in establishing development standards to control development in the master plan area:
 - a. Incorporate the development standards as adopted by the ordinance codified in this section; or
 - b. Propose new development standards (which may incorporate some of the standards in this section). Development standards that differ from the existing land use code requirements will be reviewed as part of master plan review.
 - c. Development standards shall address:
 - (1) Permitted, accessory and conditional uses and uses permitted with administrative review;
 - (2) Floor area ratios for office, commercial and industrial development, where permitted;
 - (3) Maximum building heights;
 - (4) Maximum lot coverage (building and impermeable surface);
 - (5) Setbacks;
 - (6) Minimum spacing between buildings;
 - (7) Circulation/access to and within each lot and/or area;
 - (8) Landscaping requirements (minimum landscaped area);
 - (9) Open space;
 - (10) Parking requirements (location, design, amount);
 - (11) Street standards;
 - (12) Signage; and
 - (13) Handicapped accessibility.

(Amended: Ord. 2012-12-14)

- 3. Covenants, Conditions and Restrictions. Notwithstanding any other provision in this section, the review authority may enter into developer agreements pursuant to RCW <u>36.70B.170</u> through <u>36.70B.210</u>. The board may also declare the master plan a planned action pursuant to RCW<u>43.21C.031</u>.
 - Other site development restrictions, such as easements and covenants, not covered by the development standards or applicable ordinances may be incorporated into the master plan, in a section stipulating covenants, conditions and restrictions that run with the land;

- b. Where separate ownership of lots within the master plan area may occur, to ensure consistency in development and protect the character of the development, the owners may be required, or may desire, to confer responsibility for maintaining common open space, communal recreational areas and facilities, private roads and landscaping to one (1) of the following:
 - (1) An association of owners that shall be created as an association of owners under the laws of the state and shall adopt and propose articles of incorporation or association and bylaws, and adopt and improve a declaration of covenants and restrictions on the common open space that is acceptable to the Prosecuting Attorney. Automatic membership in the association upon purchase of property and association fees shall be contained in covenants that run with the land. The association must have the power to levy assessments. Nonpayment of association fees can become a lien on the property; or
 - (2) Dedication to a public agency that agrees to maintain the common open space and any buildings, structures or other improvements which have been placed on it.
- 4. Other conditions which may be addressed in this section of the master plan document are agreements and assurances on the part of the applicant and on the part of the county with respect to future development. Other general provisions may be included in the final master plan: effective date, duration, cooperation and implementation, intent and remedies, periodic review, dispute resolution, assignment, relationship of parties, hold harmless, notices, severability and termination, time of essence, waiver, successors and assigns, governing state law, constructive notice and acceptance, processing fees.
- 5. The owner may choose to establish architectural design guidelines to promote consistency throughout the development. Administering the guidelines shall be the responsibility of the owner of the site or the association of owners. The guidelines may consist of, for example, roof pitches, building materials, window treatments, paving materials, and building articulation, etc.
- 6. The comprehensive plan map shall be amended to add the suffix "-mp" to the site at the time of annual review for all approved master plans approved in the previous calendar year.
- G. Final Master Plan Review.

The final master plan shall be submitted in conjunction with the final construction/site plan application, as required under Section 40.520.040(F).

H. Master Plan Approval Timelines.

The master plan approval timelines shall be those established under Section 40.500.010(B).

(Note: Section <u>40.520.060</u>, Post-Decision Procedures, addresses the process for subsequent changes to a master plan; and Section <u>40.510.020</u>(H) addresses appeals.)

(Amended: Ord. 2006-04-18; Ord. 2011-03-09)

40.560.010 Plan Amendment Procedures

A. Purpose.

The purpose of this section is to provide guidance as to how the comprehensive plan will be updated and amended over time. Amendments to the comprehensive plan may involve changes in the written text or policies of the plan, or in the map designations adopted as part of the plan, Arterial Atlas, or to supporting documents, including capital facilities plans. This section states the specific procedures and review criteria necessary to process comprehensive plan amendments. Plan amendments will be reviewed in accordance with the state Growth Management Act (GMA), the countywide planning policies, the community framework plan, the goals and policies of the comprehensive plan, local city comprehensive plans, applicable capital facilities plans, official population growth forecasts and key growth indicators.

(Amended: Ord. 2007-09-13)

B. Overall Method of Review.

Proposed plan amendments that are submitted for review shall be subject to the applicable criteria of this section. The review shall be processed by Type IV procedures in Section <u>40.510.040</u>. Applications for plan map amendments are generally processed in conjunction with concurrent rezone requests. Zoning map amendments must be to a zone corresponding to the requested comprehensive plan map designation. Concurrent zoning map amendments must meet all the approval criteria of this chapter and zone changes consistent with the comprehensive plan map shall be considered subject to the approval criteria of Section <u>40.560.020</u>.

(Amended: Ord. 2007-09-13)

C. Applicability.

The criteria and requirements of this section shall apply to all applications or proposals for changes to the comprehensive plan text, policies, map designations, zoning map or supporting documents. For the purposes of establishing review procedures, criteria and timelines, amendments shall be distinguished as follows:

- 1. Countywide comprehensive plan map changes involving urban growth area (UGA) boundary changes and rural lands uses on a rotational basis;
- 2. Comprehensive plan map changes not involving a change to UGA boundaries;
- 3. Comprehensive plan policy or text changes;
- 4. Arterial Atlas amendments;
- 5. Changes to other plan documents (such as capital facilities); and
- 6. Out-of-cycle amendments limited to the following:
 - a. Emergency;
 - b. The initial adoption of a subarea plan, only to a plan that does not modify the comprehensive plan policies and designations applicable to the subarea;
 - c. The adoption or amendment of a shoreline master program;
 - d. To resolve an appeal of a comprehensive plan filed with the Growth Management Hearings Board or from a court of competent jurisdiction; and
 - e. Siting of major industrial developments and/or master planned locations outside UGA boundaries consistent with the requirements of state statute;
 - f. The amendment of the capital facilities element of a comprehensive plan that occurs concurrently with the adoption of the county budget.

Item (1) above may only occur consistent with RCW <u>36.70A.130</u>. Items (3), (4), (5) and (6) above may only be initiated by the county. Item (2) above may be initiated by either the county or a property owner.

(Amended: Ord. 2004-09-02; Ord. 2007-09-13)

- D. Plan Map Changes Procedure.
 - 1. Applications for all plan amendments shall be considered legislative actions, subject to Type IV procedures of Section <u>40.510.040</u>.
 - 2. Site-specific plan map amendments (annual reviews) requested by private parties shall be considered legislative actions, subject to Type IV procedures of Section 40.510.040.
 - 3. Submittal Requirements and Timelines of the Annual Review. All applications for site-specific plan map amendments not involving a change to UGA boundaries requested by parties other than the county shall be submitted as follows:
 - a. Between October 1st and November 30th, applicants shall submit a pre-application form containing all of the following information:
 - (1) The pre-application fee, as specified in county fee ordinance;
 - (2) Application form signed by the owner(s) of record;

- (3) Description of request;
- (4) GIS packet;
- (5) Related or previous permit activity; and
- (6) A statement on how the plan/zone change request is consistent with all of the applicable policies and criteria in the comprehensive plan and this chapter.
- b. Between October 15th and December 31st, county staff and applicants shall complete preapplication meetings.
- c. Between January 1st and January 31st, applicants shall submit an application form containing all of the following, including the information required by Section 40.510.030(C)(3):
 - (1) The applicable comprehensive plan and rezone application fees;
 - (2) SEPA checklist and applicable fee;
 - (3) Copy of deed, real estate contract or earnest money agreement;
 - (4) A full analysis of how the plan/zone change request is consistent with the applicable policies and criteria in the comprehensive plan and this chapter;
 - (5) A market analysis and a transportation analysis; and
 - (6) Any additional information the applicant believes is necessary to justify the amendment.
- d. Between February 1st and April 1st, initial county staff review shall include the following:
 - (1) Distribution of applications requesting an amendment to an urban growth area boundary or seeking to amend a designation within an urban boundary to the affected city;
 - (2) Completion of county SEPA official determination;
 - (3) Circulation and publication of SEPA determinations to applicant, affected jurisdiction(s), neighborhood associations and agencies; and
 - (4) Preparation of a single staff report and recommendation based on an assessment of cumulative impacts of plan change requests, and any other plan changes initiated by the county.
- e. The above process and timeline is intended as a guideline. Actual processing time may depend upon the number of applications and activity level at the time of formal applications.
- f. If the applicant has not supplied the required information by March 15th, the responsible official shall inform the applicant in writing that no further consideration will be given to the request for this annual review cycle.
- g. Following completion of Sections <u>40.560.010(D)(3)(a)</u> through (D)(3)(e), county staff shall schedule public hearings before the planning commission. Following the completion of the planning commission public hearings, county staff shall schedule public hearings before the board and forward to the board the planning commission recommendations.
- h. After the public hearing by the board, the board will adopt a single resolution disposing of all cases.
- i. Burden of Proof. The burden of proving consistency with the criteria for plan amendments shall be upon the proponent.
- 4. Annual review applications will not be accepted for properties within an urban growth boundary which are in the process of being annexed.

(Amended: Ord. 2007-09-13; Ord. 2007-11-13)

E. Governmental Coordination.

- 1. The county will coordinate with each city and town, the annual review processes. Annual reviews shall be established to occur within each jurisdiction at least once a year.
- 2. These coordinated annual reviews shall be subject to the criteria of this chapter and that of the applicable jurisdiction and include the following:
 - a. Each urban area annual review, including applications initiated by a city, shall assess the cumulative impacts of all potential or requested changes to the comprehensive plan map and policies throughout the specific urban areas as well as, to the countywide plan;
 - b. Proposals that would result in urban development outside of an adopted urban boundary shall not be permitted unless the boundary is amended; and
 - c. Cities, special districts and the county shall cooperate to preserve and protect natural resources, agricultural lands, open space and recreational lands within and near the urban areas.
- 3. Individual annual review applications may be submitted once a year to the applicable jurisdiction based on a schedule adopted by that jurisdiction. To the extent possible, the same schedule should be adopted by the county and each city/town for each urban area to facilitate mutual review and assessment of the applicable criteria. The following procedure is recommended for consideration of plan amendments or updates:
 - a. After November 30th, distribute copies of pre-application forms submitted by applicant to affected city and agencies;
 - b. Between October 15th and December 31st, complete pre-application meetings with county staff, applicants and affected city and agencies in attendance;
 - c. Between January 1st and February 28th, distribute fully complete applications with any additional information to affected jurisdictions to facilitate their review process;
 - d. In coordinating with the county, the cities shall submit written recommendation or additional information to the county;
 - e. The county shall circulate initial review including SEPA determination and other pertinent information to the affected city and agencies; and
 - f. The county will schedule public hearings before planning commission followed by public hearings before the board.

(Amended: Ord. 2007-09-13)

F. Comprehensive Plan Map Changes – General.

All plan map changes shall be accomplished through the following:

- 1. Changes approved by the county as a result of a comprehensive periodic review of the plan to be initiated by Clark County at minimum seven (7) year intervals;
- 2. Changes approved by the county in response to county, or property owner request not more than once per calendar year;
- 3. Out of cycle amendments initiated and approved by the county at any time;
- 4. Applications for map changes and urban growth area boundary amendments shall be consistent with the comprehensive plan matrix table or accompanied by concurrent rezone applications;
- 5. A county-initiated proposal for siting major industrial facilities and/or master planned locations consistent with RCW <u>36.70A.365</u> and <u>36.70A.367</u>, and processed if accompanied by a current property owner-submitted rezone application;
- 6. The county shall assess the cumulative impacts of all plan map changes against the comprehensive plan, plan text, map and relevant implementing measures. Monitoring benchmarks may be used to assess impacts.

(Amended: Ord. 2004-09-02; Ord. 2007-09-13)

G. Criteria for All Map Changes.

Map changes may only be approved if all of the following are met:

- 1. The proponent shall demonstrate that the proposed amendment is consistent with the Growth Management Act and requirements, the countywide planning policies, the community framework plan, comprehensive plan, city comprehensive plans, applicable capital facilities plans and official population growth forecasts; and
- 2. The proponent shall demonstrate that the designation is in conformance with the appropriate locational criteria identified in the plan; and
- 3. The map amendment or site is suitable for the proposed designation and there is a lack of appropriately designated alternative sites within the vicinity; and
- 4. The plan map amendment either: (a) responds to a substantial change in conditions applicable to the area within which the subject property lies; (b) better implements applicable comprehensive plan policies than the current map designation; or (c) corrects an obvious mapping error; and
- 5. Where applicable, the proponent shall demonstrate that the full range of urban public facilities and services can be adequately provided in an efficient and timely manner to serve the proposed designation. Such services may include water, sewage, storm drainage, transportation, fire protection and schools. Adequacy of services applies only to the specific change site.

(Amended: Ord. 2007-09-13)

H. Additional Criteria for Commercial Map Changes.

Amendments to the plan map for designation of additional commercial land or for changing the zoning from one commercial district to another shall meet the following additional requirements:

- 1. A market analysis using the weighted block group centroid retrieval method shall be submitted which verifies the need for the new commercial area or center; and
- 2. A land use analysis of available commercially designated and zoned land in the market area of the proposed site shall be submitted which demonstrates that the existing commercial land is inadequate. The most recent vacant lands model must be used for the land use analysis.

(Amended: Ord. 2008-12-15)

- I. Additional Criteria for Rural Map Changes.
 - 1. Amendments to the plan map for (a) changing a natural resource land designation to either a smaller lot size natural resource land designation or to a rural designation, or (b) creating or expanding a rural center, shall demonstrate that the following criteria have been met:
 - a. The requested change shall not impact the character of the area to the extent that further plan map amendments will be warranted in future annual reviews; and
 - b. The site does not meet the criteria for the existing resource plan designation; and
 - c. The amendment shall meet the locational criteria for the requested designation.
 - 2. a. The creation of, expansion of, or change of land use within a rural center shall be considered and evaluated by the county through the annual review process under Chapter 40.560.
 - b. Before the county considers establishing a new rural center, the proponent(s) shall submit to the county a petition signed by at least sixty percent (60%) of the property owners of the land within the boundaries of the proposed new rural center.

(Amended: Ord. 2007-09-13; Ord. 2008-12-15)

J. Additional Criteria for Rural Major Industrial Map Changes.

This section governs designations outside of UGAs for major industrial developments under RCW 36.70A.365 and major industrial land banks under RCW 36.70A.367.

- 1. Application. Rural industrial development sites pursuant to RCW <u>36.70A.365</u> or <u>36.70A.367</u> require a comprehensive plan and zone change, and shall be processed as a Type IV process pursuant to Section <u>40.510.040</u> and this chapter.
- 2. Rural industrial designations shall require a minimum of one hundred (100) acres and shall be designated as follows:
 - a. Comprehensive Plan.
 - (1) Major industrial developments (light industrial).
 - (2) Major industrial land banks (light industrial).
 - b. Zoning.
 - (1) Major industrial developments (IL).
 - (2) Major industrial land banks (IL).
- 3. Process. Prior to formally proposing a designation under this section, the county shall:
 - a. Undertake an inventory of available urban industrial land;
 - b. Consult with affected city(ies) regarding a proposed designation;
 - c. Make a preliminary assessment that the applicable statutory criteria are met and that the proposed location is superior to other potential rural sites;
 - Negotiate an appropriate or statutorily required interlocal agreement with affected city(ies); and
 - e. Complete a master plan for the development site as required pursuant to Section 40.520.075.
- 4. Approval Criteria.
 - a. In addition to the other applicable designation criteria under this chapter, major industrial developments or major industrial land banks may only be approved upon a finding that the requirement and criteria of RCW 36.70A.365 or 36.70A.367, respectively, are met.
 - b. Concomitant Rezone Agreement. No designation under this section shall be approved unless accompanied by a concomitant rezone agreement (or development agreement) which at a minimum assures compliance with statutory requirements and criteria, including the limitations on nonindustrial uses in RCW <u>36.70A.367(2)(k)</u> for a major industrial land bank.
- 5. Adjacent Non-Urban Areas. A designation under this section shall not permit urban growth in adjacent non-urban areas.

(Amended: Ord. 2004-09-02; Ord. 2007-09-13; Ord. 2008-12-15; Ord. 2012-12-14; Ord. 2014-12-16)

K. Rezones/Zone Changes. Rezone applications considered with a plan map amendment request shall be reviewed consistent with the plan matrix table and according to the procedures and timing specifications for plan map amendment specified in this section and shall comply with Section 40.560.020 and Chapter 40.510. Rezone applications proposing a change from urban holding to an urban zoning district that is consistent with the comprehensive plan map designation shall be processed through a Type IV process initiated by the county and consistent with the procedures and criteria identified in the special implementation procedures section in Chapter 13 of the comprehensive plan. See also Section 40.560.020(G).

(Amended: Ord. 2007-09-13; Ord. 2008-06-02; Ord. 2008-12-15)

L. Mixed Use Designation Zone Change Requests.

The purpose of this section is to establish the requirements and procedures for the review and approval of rezone application(s) under the comprehensive plan mixed use designation. It is also intended that this section be utilized to implement pertinent county policies relating to mixed use development in a manner compatible with the comprehensive plan policies.

1. Action Required.

- a. Applications for zone changes shall be reviewed through a Type III procedure in the same manner and with the same public notice procedure as is required for any other change of zoning.
- If a contiguous land area is proposed to be added to an existing mixed use designation, the application shall be subject to the plan change procedural ordinance and applicable criteria.
- 2. Criteria. Before an area designated mixed use (MX) on the comprehensive plan is rezoned, the applicant shall demonstrate that:
 - a. The request is consistent with the plan policies and locational criteria and the purpose statement of the requested zoning district;
 - b. Requested zone change is consistent with the plan designation to zoning matrix table;
 - c. The uses to be permitted and the development standard to be applied in the proposed district will promote the goals of the comprehensive plan and other applicable policies adopted by the county, particularly the mixed use policies in Chapters 1, 2, 5, 9 and 10 of the comprehensive plan;
 - d. The proposed rezone and development would be integrated in a manner that provides opportunities to combine residential, commercial or other uses within individual structures, or within adjacent structures or adjacent properties;
 - e. The proposed zone is the most appropriate, taking into consideration the purposes of each zone, the zoning pattern of surrounding land and the policies and intent of the mixed use plan designation;
 - f. The requested zone change shall meet the standards for the MX zoning district; and
 - g. Public services are demonstrated to be capable of supporting the uses allowed by the zone, or will be capable by the time development is complete.

(Amended: Ord. 2004-09-02; Ord. 2007-09-13; Ord. 2008-12-15)

- M. Additional Required Criteria Specific to Urban Growth Area (UGA) Boundary Map Changes.
 - 1. The county shall adopt countywide growth targets and regional sub-allocations, and map corresponding UGA boundaries and designations as follows:
 - a. Adopt countywide twenty (20) year target population and employment levels consistent with official State of Washington Office of Financial Management population growth forecasts ranges; and
 - b. Officially sub-allocate the adopted countywide population and employment targets to urban growth areas associated with each incorporated municipality in the county, and to the remaining rural area; and
 - c. Adopt urban growth area boundaries and comprehensive plan land use designations which are consistent in their sizes and designations with the official sub-allocation for each UGA and the rural area.
 - 2. To allow for a comprehensive review and assessment of cumulative impacts, all UGA boundary review proposals shall be initiated by the county as part of a periodic review and update of the plan.
 - 3. Any expansion to the UGA shall be accompanied by a demonstration that necessary urban services can and will be provided within ten (10) years' time. Such a demonstration shall include a need analysis estimating what urban services will be required, both in the expansion area and elsewhere in the county, and estimates as to when such services will be needed. Written documentation shall be provided from service providers indicating when, how, at what cost, and from which funding sources service will be provided.
 - 4. The extent of a UGA boundary expansion shall be that necessary to provide a minimum ten (10) and a maximum twenty (20) year supply of vacant and buildable lands within the UGA. The calculation of supply shall be based on population growth projections within the UGA, where such projections are consistent with adopted countywide growth targets and regional

- sub-allocations. If necessary, the county may adjust countywide growth targets and regional sub-allocations; provided, that they are consistent with official OFM forecasts.
- 5. In evaluating potential changes to a particular UGA boundary, the county shall consider countywide implications for other UGAs and their sub-allocations.
- 6. The amendment shall address the assumptions, trends, key indicators and performance measures established in the land use element, Chapter 1, of the comprehensive plan.
- 7. The amendment does not include lands that are designated as natural resource (agricultural, forest, mineral resource) unless such lands are also designated with an urban reserve or industrial urban reserve overlay.
- 8. The amendment only indicates lands within the urban reserve area.
- 9. The following shall not apply to Sections 40.560.010(M)(1) through (10):
 - a. Correction of technical mapping errors involving small area or few properties;
 - b. An order from a court of competent jurisdiction or as a result of a Growth Management Hearings Board remand.
- 10. The county shall exercise its best efforts to coordinate UGA boundary change proposals with the affected city(ies), including the preparation of joint staff recommendations where possible. Unless waived by the affected city(ies), such city(ies) shall be given at least sixty (60) days' notice of the proposal prior to a county hearing thereon.

(Amended: Ord. 2006-09-13; Ord. 2007-09-13; Ord. 2008-12-15)

- N. Comprehensive Plan Policy or Text Changes.
 - 1. Action Required. Plan policy or text changes shall be accomplished through the changes initiated and approved by the county. These changes may occur as part of the periodic review update to occur consistent with RCW 36.70A.130, or as part of annual changes to the plan once per calendar year, or as part of emergency amendments which may be brought forward at any time, subject to applicable provision of this chapter.
 - 2. Required Criteria. Plan text or policy changes may be approved only when all of the following are met:
 - a. The amendment shall meet all the requirements of and be consistent with the Growth Management Act and other requirements, the countywide planning policies, the community framework plan, the comprehensive plan, local comprehensive plans, applicable capital facilities plans and official population growth forecasts.
 - b. The amendment, when applicable, shall address the assumptions, trends, key indicators and performance measures established in the land use element, Chapter 1, of the comprehensive plan.
 - c. The county shall assess the cumulative impacts of all plan policy or text changes against the comprehensive plan, plan text, map and relevant implementing measures.

(Amended: Ord. 2007-09-13; Ord. 2008-12-15)

- O. Arterial Atlas Amendments.
 - 1. Action Required. Arterial Atlas amendments shall be accomplished through the changes initiated and approved by the county. These changes may occur as part of the periodic review update to occur consistent with RCW 36.70A.130, or as part of annual changes to the plan once per calendar year, or as part of emergency amendments which may be brought forward at any time, subject to applicable provisions of this chapter.
 - 2. Required Criteria. Arterial Atlas amendments may be approved only when all of the following are met:
 - a. There is a need for the proposed change;
 - b. The proposed change is compliant with the Growth Management Act;

- c. The proposed change is consistent with the adopted comprehensive plan, including the land use plan and the rest of the Arterial Atlas;
- d. The proposed change is consistent with applicable interlocal agreements; and
- e. The proposed change does not conflict with the adopted Metropolitan Transportation Plan.

(Amended: Ord. 2007-09-13; Ord. 2008-12-15)

- P. Other Plan Amendment Categories.
 - 1. Capital facilities plan and updates shall be reviewed at a minimum every four (4) years in Type IV public hearings conducted by the planning commission and board for those facilities subject to county jurisdiction. School capital facility plan and updates shall be reviewed at minimum two (2) year intervals.
 - 2. The Clark County parks, recreation and open space plan shall be reviewed annually by the Clark County parks advisory board and the board. Any amendments thereto which necessitate changes to the comprehensive plan shall be reviewed in public hearings by the planning commission and the board.
 - 3. In updating capital facilities plans, policies and procedures, the county must determine that these updates are consistent with applicable policies and implementation measures of the comprehensive plan, and in conformance with the purposes and intent of the applicable interjurisdictional agreements.

(Amended: Ord. 2007-09-13; Ord. 2008-12-15; Ord. 2010-12-12)

- Q. Out-of-Cycle Amendments.
 - 1. Revisions to the comprehensive plan may be considered more frequently than once per year under the following circumstances:
 - a. Emergency in which a delay in action would result in a significant public harm;
 - b. The initial adoption of a subarea plan that does not modify the comprehensive plan policies and designations applicable to the subarea;
 - c. The adoption or amendment of a shoreline master program;
 - d. To resolve an appeal of a comprehensive plan filed with a Growth Management Hearings Board or from a court of competent jurisdiction; and
 - e. Siting of major industrial developments and/or master planned locations outside UGAs consistent with the requirements of RCW 36.70A.365 and 36.70A.367.
 - Plan amendments reviewed under these conditions shall be considered legislative actions, subject to Type IV procedures of Section <u>40.510.040</u>.
 - 3. All amendments shall be considered subject to the review criteria established in this chapter.

(Amended: Ord. 2004-09-02; Ord. 2007-09-13; Ord. 2008-12-15)

R. Siting of State and Regional Public Facilities of a Countywide or Statewide Nature.

Plan amendments to implement the policies of the comprehensive plan regarding proposals for siting essential public facilities such as airports, state educational facilities and other institutions necessary to support community development may be considered as follows:

- 1. Government facilities may be established as provided in other land use districts through the procedures specified in the applicable district without plan amendment.
- 2. Application for siting of public facilities may be approved if criteria, as noted herein, are met:
 - a. The county shall in cooperation with other jurisdictions ensure that siting of regional facilities is consistent with all elements of the adopted county comprehensive plan, local city plan and other supporting documents;

- b. The proposed project complies with all applicable provisions of the comprehensive plan, including countywide planning policies;
- c. The proposal for siting of a public facility contains interjurisdictional analysis and financial analysis to determine financial impact and applicable intergovernmental agreement;
- d. Needed infrastructure is provided for;
- e. Provision is made to mitigate adverse impacts on adjacent land uses;
- f. The plan for the public facilities development is consistent with the county's development regulations established for protection of critical areas; and
- g. Development agreements or regulations are established to ensure that urban growth will not occur if located adjacent to non-urban areas.

(Amended: Ord. 2007-09-13; Ord. 2008-12-15)

- S. Additional Criteria for Surface Mining Overlay Changes.
 - 1. Designation of additional areas with the surface mining overlay shall only occur if:
 - a. The designation criteria in the comprehensive plan have been met;
 - b. The quantity and characteristics of the resource including the size of the deposit, the depth of overburden, the distance to market, and the cost of transport and resource availability in the region suggest that mining is economically viable; and
 - c. At least sixty percent (60%) of the area within one thousand (1,000) feet of the proposed mineral resource land is characterized by parcels of five (5) acres or larger.
 - Removal of the surface mining overlay shall only occur if one (1) of the following conditions is met:
 - a. The mineral resources have been depleted;
 - b. There is evidence that the mining of the mineral resource is not economically feasible based on the factors listed in Section 40.560.010(S)(1)(b);
 - c. Environmental or access constraints make it impractical to mine the resource; or
 - d. The area has been brought into an urban growth boundary or adjacent land uses or developments are incompatible with mineral extraction.

(Added: Ord. 2014-12-06)

T. Cumulative Impact.

In reviewing all prospective comprehensive plan changes, the county shall analyze and assess the following to the extent possible:

- 1. The cumulative impacts of all plan map changes on the overall adopted plan, plan map and relevant implementing measures, and adopted environmental policies;
- 2. The cumulative land use environmental impacts of all applications on the applicable local geographic area and adopted capital facilities plans; and
- 3. Where adverse impacts are identified, the county may require mitigation. Conditions which assure that identified impacts are adequately mitigated may be proposed by the applicant and, if determined to be adequate, imposed by the county as a part of the approval action.

(Amended: Ord. 2007-09-13; Ord. 2008-12-15; Ord. 2014-12-06)

U. Fees.

Application fees for all comprehensive plan and zone changes shall be considered as follows:

1. Filing fees for all plan amendments and zone changes shall be considered subject to the provisions of Chapter 6.110A.

2. If multiple similar applications are received in a year, fees set in Section $\frac{40.570.100}{(B)}$ may be adjusted downward by the responsible official to reflect actual cost.

(Amended: Ord. 2004-09-02; Ord. 2007-09-13; Ord. 2008-12-15; Ord. 2014-12-06)



Exhibit 4. Exa	mple Code	Provisions
----------------	-----------	-------------------

Location	Urban growth will not occur in adjacent nonurban areas	Provision is made to mitigate adverse impacts on designated resource lands	Infrastructure Standards	Other
Lewis County Float Glass Manufacturing Facility (RCW 36.70A.365): LCC 17.21 Transalta (RCW 36.70A.368): LCC 17.20B	17.21.050, Buffers from nonurban areas: To further protect adjacent nonurban lands, the master plan approved under Chapter 17.20 LCC for this major industrial development shall include the buffers and setbacks included in the Application, as amended, including the stipulation that the south boundary of the master plan will be north of Olequa Creek and that the area of Olequa Creek and the associated wetlands be protected by a covenant or easement prohibiting all development therein. Except for the electrical substation, no buildings shall be permitted in the setbacks or buffers. Berms, walls, the rail spur, roads and utilities may be placed in the buffers and setbacks. LCC 17.21.070, Protection of Nonurban Lands: (1) By operation of state law, the site of any major industrial development approved under this title becomes an unincorporated urban growth area, but surrounding lands will remain designated rural and those surrounding lands may potentially be designated in part as resource lands. The following measures assure the protection of such lands from urban growth: (a) This specific major industrial development is consistent with the uses authorized in RCW 36.70A.365. (b) No new water facility or wastewater facility shall be extended to uses outside the boundaries of this specific major industrial development (except where such services must extend through the rural or resource areas between this major industrial development and another urban growth area) unless such extensions are consistent with state law and the Lewis County comprehensive plan and have been approved by Lewis County. (c) No boundary change to this major industrial development site shall be made without an amendment to the comprehensive plan land use map consistent with the requirements of RCW 36.70A.365 and Chapter 17.20 LCC. 17.20B.050 Criteria for approval. (3) The master plan shall identify buffers to separate the master planned industrial development from incompatible but lawful rural areas, if any;	17.21.080 Mitigation of adverse impacts on resource lands. This specific major industrial development has no adverse impact on any adjacent or nearby resource lands.	17.21.030 Provision for infrastructure, facilities and services. The Chapter 17.20 LCC master plan approval shall assure that all new infrastructure is provided for, directly or by agreement, by a condition from the examiner requiring the applicant to be responsible for all costs of new infrastructure; provided, however, this requirement does not preclude use of government programs that fund portions of infrastructure to facilitate economic development and needed community facilities. The county may accept the applicant's voluntary pro-rata contributions for any county road improvements identified by the environmental documents prepared for this major industrial development. Urban governmental services may be provided to this major industrial development so long as such services are not connected to uses in nonurban areas unless such connections are consistent with state law and the Lewis County comprehensive plan and have been approved by Lewis County. Consistent with existing local, state, and federal laws, water and natural gas pipelines and electric power lines and facilities, and railroad tracks may cross nonurban areas to serve this specific major industrial development. 17.20B.050 Criteria for approval. (6) The water and wastewater facilities developed for the industrial park shall not be used or available outside of the boundaries of the designated master planned industrial development in order to assure that the new development will not encourage urban growth outside the boundaries of the approved urban growth area(s);	17.21.060 Environmental protection. Environmental protection issues including air quality, water quality, and water quantity are addressed by mitigation measures included in the Final Environmental Project Statement (FEIS) published on July 14, 2004. To further protect air quality, the project shall obtain air quality permits from the Washington State Department of Ecology ("Ecology") and the Southwest Washington Clean Air Agency ("SWCAA"). To further protect water quality and quantity, any groundwater withdrawn for this specific major industrial development shall require necessary permits from Ecology or the Lewis County water conservancy board. To further protect water quality and quantity. stormwater shall be managed as required by Chapter 15.45 LCC; provided, however, stormwater management for this specific major industrial development shall be designed for the 100-year, 24-hour storm event.
Whatcom County Cherry Point (RCW 36.70A.365) Part is zoned as Heavy Impact Industrial and part is zoned Light Impact Industrial – regulations draw from Light Impact Industrial	Light Impact Industrial District: 20.66.550 Buffer area. .551 When a parcel situated within this district adjoins an Urban Residential, Urban Residential Medium Density, Urban Residential-Mixed, Rural or Residential Rural District, or county or state roads designated as or proposed for improvements to principal arterial status, setbacks shall be increased to 50 feet. A minimum of 25 feet shall be landscaped consistent with the requirements of WCC 20.80.345. .552 If any part of said buffer area is separated from, or sold to any contiguous or	There are no designated resource lands that abut.	No unique standards – meet County Code.	
	adjacent owner, lessee or user, the parcel so separated or sold shall be used only as a buffer area in accordance with the above requirements. .553 Required buffers may be provided off-site by written agreement in the form of a deed restriction on the off-site parcel that runs with the land and shall be filed with the county auditor. The off-site buffer agreement shall be written so that it may be revised or rescinded in the event that land use or zoning designations are changed in such a way that the buffer becomes no longer necessary.			

Location	Urban growth will not occur in adjacent nonurban areas	Provision is made to mitigate adverse impacts on designated resource lands	Infrastructure Standards	Other
	23.12.240 Master Planned Industrial Development Standards (h) Development Standards: The following development standards shall apply:		23.12.240 Master Planned Industrial Development Standards (h) Development Standards: The following development standards shall apply:	
	 (11) Perimeter Site-screening and Landscaping: The perimeter of a master planned industrial development shall be site-screened with a six-foot high, view-obscuring fence and shall include at a minimum a ten (10) foot wide landscape strip adjacent to the fence and within the development consisting of a combination of shrubs, trees and ground cover; (14) Open space and landscaped areas shall be provided. A landscaping plan shall be prepared consistent with requirements of and incorporating the development standards of GCC §23.12.160. A visual buffer shall be established along the perimeter, appropriate to the project, if required by the Administrative Official; 		(3) Water Quality: Shall meet the requirements specified in GCC § 23.12.080.	
			(4) Water Supply: Shall demonstrate adequate and available water to serve each phase of the development as specified in GCC § 23.12.050.	
			(5) Sewage Disposal: Shall demonstrate adequate sewage disposal to serve each phase of the development as specified in GCC § 23.12.060.	
			(6) Stormwater Drainage. All excess stormwater drainage created by development shall be retained on site, and shall meet the requirements and standards GCC § 23.12.080. A drainage plan shall be prepared as specified in GCC § 23.12.080 for review by the County;	
			(7) Roads, streets, and access drives within and adjacent to the MPI shall met the requirements specified in GCC § 23.12.100, §23.12.110, § 23.12.120 and § 23.12.140.	
			(8) MPI parking shall be screened from view from public rights-of-way.	
			(10) Utilities: All utilities, including irrigation, domestic water and sewer, electrical distribution, telephone, and cable TV, shall be installed prior to or in conjunction with construction of permitted buildings in the master planned industrial development. The internal water system shall include fire hydrants located at the direction of the Fire Marshall, in consultation with the appropriate Fire Department or Fire District;	
Jefferson County Not Designated Yet (Policies and Code Developed)	18.15.630 Urban growth in adjacent nonurban areas. Chapter 36.70A RCW requires that development regulations are established to ensure that urban growth will not occur in nonurban areas adjacent to major industrial developments. Jefferson County rural land use districts are characterized by rural densities (i.e., one dwelling unit per five or more acres for rural residential and less dense for resource lands). In order to ensure that these controls remain effective, it should be noted that proximity to a major industrial development urban growth area or development or extension of infrastructure shall not provide a basis for a Comprehensive Plan amendment to change the land use district for property adjacent to a major industrial development to a land use district with greater development density or more intensive uses.	18.15.610 Approval criteria. (9) Provision is made to mitigate adverse impacts on designated agricultural lands, forest lands, and mineral resource lands via interior lot lines buffers per subsection (3) of this section and other case- or site-specific measures as determined through State Environmental Policy Act review;	No unique standards – meet County Code.	18.15.625 Phasing of development, expansion, future use of land, abandonment of site, and reverting to previous land use district. (4) The owners of land zoned and used for major industrial development and/or the conditional use permittee and/or other entity as appropriate for particular circumstances shall be responsible for appropriate and suitable environmental remediation and/or restoration of the site in the case of abandonment of the industrial or commercial operation. The responsible part shall be identified in the development agreement and/or conditional use permit. The responsibility for appropriate and suitable environmental remediation and/or restoration will be
	18.15.610 Approval criteria. (6) Buffers are provided between the major industrial development and adjacent nonurban areas and managed according to an approved landscape plan, per JCC 18.30.130, Landscaping/screening, except that buffers for major industrial developments shall be 50 feet of Screen-B landscaping for road frontages and 100 feet of Screen-A landscaping for interior lot lines along any portion adjacent to a nonurban area, including rural residential districts and designated resource lands, except as may be varied by the administrator under JCC 18.30.130(2)(b);			determined through environmental review of the application and commensurate with the impacts of the specific use permitted. An environmental remediation and/or restoration plan shall be established in the development agreement and conditional use permit approval.

