Camp Hope Master Plan Board of County Councilors Work Session November 9, 2016

Presentation led by:



Bill Bjerke, Parks Manager Karen Llewellyn, Volunteer Program Coordinator Kevin Tyler, Vegetation Management Division Manager James Mattila, Camp Hope Board Member Chuck Cox, Camp Hope Board Member

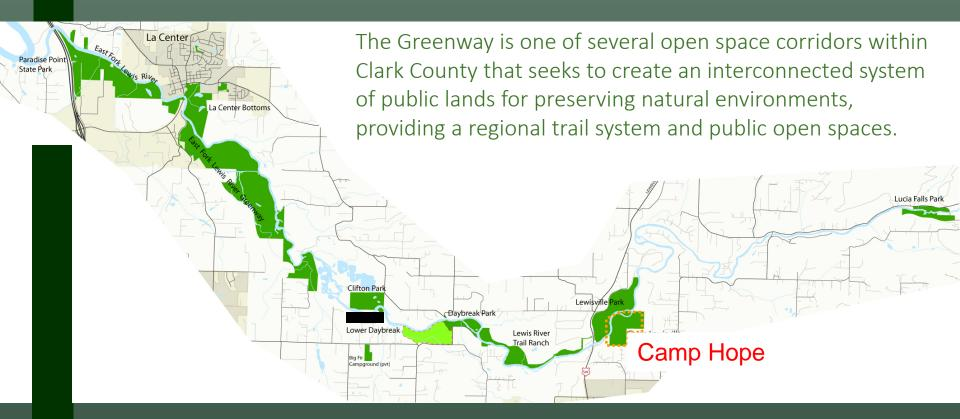
# Clark County Parks Advisory Board

#### Summary of Camp Hope Master Plan

The Camp Hope Master Plan intends to guide the redevelopment of the former Camp Lewisville site to create a more viable recreational and educational asset for the Clark County park system.



# Site Context: East Fork of the Lewis River Greenway



The Camp Hope site contains significant natural areas that contribute to the preservation of riparian corridor habitat along the EFLR. The future regional trail alignment would be on the other side of the EFLR through Lewisville Park.

### Location




Located north of Battle Ground and south of Lewisville Park, Camp Hope is within two parcels totaling 107 acres.



#### Camp Hope Master Plan

# Site History

- 1936: Clark County took ownership as part of the Lewisville Park acquisition
- 1946-1996: Girl Scouts leased site for their exclusive use
- Girl Scouts added the four camping areas & other structures
- 1996: study concluded Camp Lewisville was not feasible for public campground
- 1997 & 2001: master plan initiated then, put on hold
- 2002: septic system upgraded to meet standards
- 2003: lodge demolished, chimney remains
- 2008: Feasibility study initiated for adaptive re-use potential
- 2011: Camp Hope organization becomes involved
- 2016: Master Plan initiated for Camp Hope redevelopment







### Access Challenges

The existing condition of NE Roper Road is a one-lane primitive road with two private driveways wedged between steep wooded slopes and the top of the river bank.

Any increase in use that would generate more than 100 total trips per day would trigger a wider road standard that would be very difficult to achieve.





## Improvements to Existing Facilities/Infrastructure



Camp Hope volunteers have restored several buildings and returned them to active use.

# Improvements to Existing Facilities/Infrastructure



Many existing structures have been stabilized, revitalized and enclosed to improve their function and use.











November 9, 2016

## Proposed Facility Redevelopment



Existing concrete pad for dining shelter





Proposed cabin



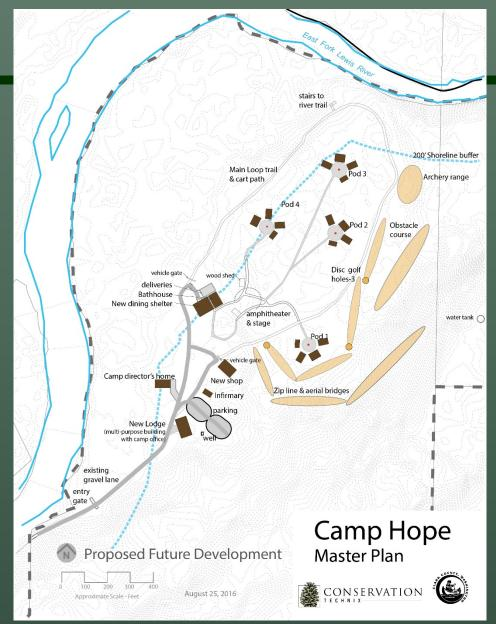


Proposed shop

# Redevelopment Plans

#### **Proposed facilities:**

- Dining shelter
- Lodge multi-purpose
- Shop (replacement)
- Cabins combined
- Toilet/shower facilities
- Obstacle course
- Zip lines/aerial bridges
- Disc golf (holes)
- Other outdoor rec amenities
- Improved trail system



### **Recreational Amenities**









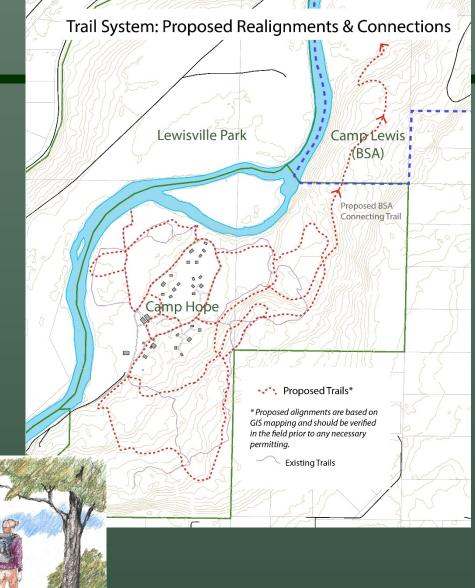


Archery, aerial bridges and zip lines, disc golf holes, hiking, obstacle courses and access to the river for water play are some of the planned amenities.

# Trail Opportunities

#### Re-align existing trails:

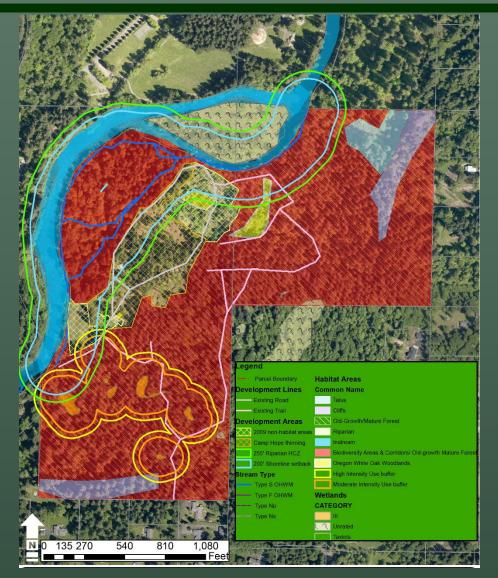
- Avoid unnecessary wetland crossing
- Avoid steep inclines
- Provide more resilient and sustainable trails
- Add connection to Camp Lewis



# **Environmental Challenges**

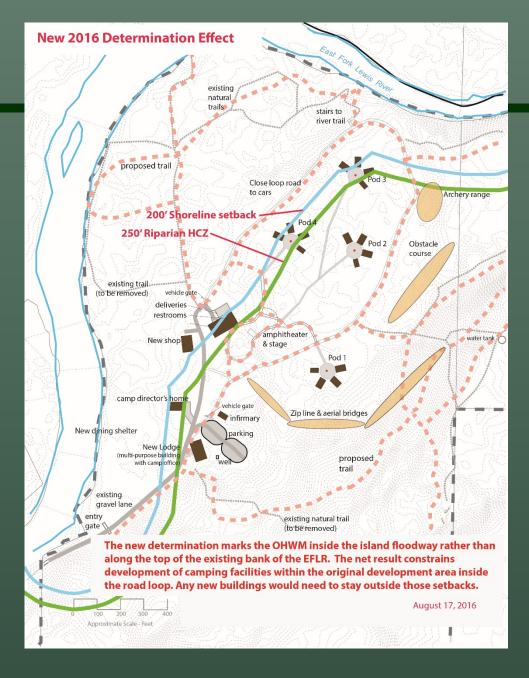
#### New determination:

- reduces the "development envelop" for facilities
- changed from 2009 to 2016 due to revised OHWM (ordinary high water mark) for the River.



# Environmental Challenges

The feasibility of any new structures within the shoreline buffer zone will determine whether existing Pods 3 and 4 are replaced with new cabins.



#### Implementation

- Development Agreement
- Phased Redevelopment
- Permitting Requirements
- Operational & Management Considerations

Implications of recent Wetland/Habitat Determination Transportation assessment for Roper Road **Development Agreement drafting/negotiation County Councilors' Work Session** Public Hearing for Development Agreement

## Questions? / Discussion









Presentation prepared by Jean Akers, RLA, AICP

17