

#### CLARK COUNTY STAFF REPORT

**DEPARTMENT:** Public Works / Engineering & Construction Division / Real Property Services DATE: January 5, 2016 REQUESTED ACTION: Declare county property surplus and execute and approve a Bargain and Sale Deed for the sale to Life Properties, LLC, for the amount of \$700,000.00; Tax parcel number 186583-000 (Miller Paint property). X Consent \_\_\_\_ Hearing \_\_\_\_ County Manager **PUBLIC WORKS GOALS:** ☐ Provide safe and efficient transportation systems in Clark County Create and maintain a vibrant system of parks, trails and green spaces Continue responsible stewardship of public funds Promote family-wage job creation and economic development to support a thriving community

Maintain a healthy, desirable quality of life ☑ Increase partnerships and foster an engaged, informed community Cultivate a nimble, responsive work force

#### **BACKGROUND**

This .64 acre property, zoned GC (commercial districts), is at the southwest corner of NE 139th Street and NE 20th Avenue, (Tax Parcel Nos. 186583-000). This parcel is the remainder after Salmon Creek Interchange Project, County Road Project (CRP) 330322. The adjoining property owner has contacted staff requesting to purchase this parcel for \$700,000.00. The property appraised at \$775,000 and Life Properties, LLC has first right of refusal. Additional costs to market, auction, and staff time correspond with the reduction in value.

#### **COUNCIL POLICY IMPLICATIONS**

☐ Make Public Works a great place to work

The proceeds from the sale will be returned to the road fund. Sale is pursuant to County Property Management Code 2.33A.120.

#### ADMINISTRATIVE POLICY IMPLICATIONS

None.

#### **COMMUNITY OUTREACH**

Life Properties, LLC has first right of refusal through property negotiations.

#### **BUDGET IMPLICATIONS**

YES	NO	
X		Action falls within existing budget capacity.
	X	Action falls within existing budget capacity but requires a change of purpose within
		existing appropriation
	X	Additional budget capacity is necessary and will be requested at the next
		supplemental. If YES, please complete the budget impact statement. If YES, this
	ł	action will be referred to the county council with a recommendation from the county
		manager.

#### **BUDGET DETAILS**

Local Fund Dollar Amount	
Grant Fund Dollar Amount	
Account	Road Fund
Company Name	

#### **DISTRIBUTION**:

DATE: \_\_\_\_\_

Board staff will post all staff reports to The Grid. http://www.clark.wa.gov/thegrid/

Som Much
Tom Grange, P.E.
Engineering & Construction Division Manager
$m / M_{\perp}$
APPROVED:
CLARK COUNTY, WASHINGTON
BOARD OF COUNTY COUNCILORS
DATE: Jun. 5, 2016
SR# SR 005-16
APPROVED:
Mark McCauley, Acting County Manager
main mecanicy, mening county manager

Public Works Director/County Engineer

#### FISCAL IMPACT ATTACHMENT

	rative F	

I.A - Explanation of what the request does that has fiscal impact and the assumptions for developing revenue and costing information.

Money received from the sale of these properties will be deposited back into the road fund. The property is being marketed pursuant to County Code CCC233A.180-(13).

Part II: Estimated Revenues	د و همچنی از این از از این حصار در			To the second se	Proposition of the section was	
	Current E	Biennium	Next B	iennium	Second 1	Biennium
Fund Number / Title	RF	Total	RF	Total	RF	Total
Road Fund/1012	\$700,000	\$700,000		\$0		\$0
		\$0		\$0		\$0
		\$0		\$0		\$0
		\$0		\$0		\$0
Total:	\$700,000	\$700,000	\$0	\$0	\$0	\$0

II.A	-	Descri	be ti	ne t	ype	ot	revenue	(grant,	tees,	etc.)
------	---	--------	-------	------	-----	----	---------	---------	-------	-------

	1,71					100		
D :	TIT.	Esti		177.		-3.		
rarr	111.	- н сті	mare	V 1 X H. 1	rner	111	rure	

III.A - Expenditures summed up

		Current Biennium		Next B	iennium	Second Biennium	
Fund Number / Title	FTE's	RF	Total	RF	Total	RF	Total
			\$0		\$0		\$0
			\$0		\$0		\$0
		·	\$0		\$0		\$0
			\$0		\$0		\$0
	Total:	\$0	\$0	\$0	\$0	\$0	\$0

III.B = Expenditure by object category

	Current l	nt Biennium Next B		iennium	Second I	Biennium
Fund Number / Title	RF	Total	RF	Total	RF	Total
Salary/Benefits		\$0		\$0		\$0
Contractual		\$0		\$0		\$0
Supplies		\$0		\$0		\$0
Travel		\$0		\$0		\$0
Other controllables		\$0		\$0		\$0
Capital Outlays		\$0		\$0		\$0
Inter-fund Transfers		\$0		\$0		\$0
Debt Service		\$0		\$0		\$0
Total:	\$0	\$0	\$0	\$0	\$0	\$0

### CLARK COUNTY, WASHINGTON RESOLUTION NO. 2016-01-09

#### IN THE MATTER OF EXECUTION OF BARGAIN AND SALE DEED FROM CLARK COUTY

5th day of	Junuary	2016 , <del>2015,</del> and	rs, Clark County, WA is in regular session this f Clark County the following is hereby executed:
<u>Document</u> Bargain and Sa	ile Deed	<u>Data</u> FROM: TO: CONSIDERATION	Clark County, Washington Life Properties, LLC 1: \$700,000.00
document(s) be	e recorded and filed.		EESOLVED that the hereinabove mentioned this resolution be filed with the County Auditor,
County Enginee	er, and in the records of the		
ATTEST:  Object Clerk of the Box	se filto		BOARD OF COUNTY COUNCIL CLARK COUNTY, WASHINGTON  Marc Boldt, Chair  Jeanne E. Stewart, Councilor  Julie Olson, Councilor  David Madore, Councilor

Tom Mielke, Councilor

After recording return to: Life Properties, LLC Attn: Paul Reed 13712 NE 20th Ave., Ste. A Vancouver, WA 98686

Document Title: Bargain and Sale Deed Grantor: Clark County, Washington Grantee: Life Properties, LLC

Legal Description: #90 Sec 26 T3N R1E WM

Serial #: 186583-000

Tom Mielke, Councilor

Project: Misc. Surplus Property/ CRP #: 11360

#### BARGAIN AND SALE DEED

THE GRANTOR, CLARK COUNTY, WASHINGTON, a political subdivision of the State of Washington, for and in consideration of Seven Hundred Thousand and No/100 Dollars (\$700,000.00), in hand paid bargains, sells, and conveys to LIFE PROPERTIES, LLC, a Washington limited liability company, Grantee the following described real estate, situated in the County of Clark, State of Washington:

### SEE LEGAL DESCRIPTION ATTACHED HERETO, WHICH BY THIS REFERENCE, IS INCORPORATED HEREIN

"SUBJECT TO the encumbrances, exceptions, easements, restrictions and reservations set forth in **Exhibit E**, which is attached hereto and made a part hereof by this reference."

The Grantor for itself and for its successors in interest does by these presents expressly limit the covenants of the deed to those herein expressed, and excludes all covenants arising or to arise by statutory or other implications.

Dated this 5th day of Juni	Wry, 2016.		GTOWN.
BOARD OF COUNTY COUNCIL CLARK COUNTY, WASHINGTON	U	<u>:</u>	
Marc Beldt, Chair		2	
Jeanne E. Stewart, Councilor			Children S. A.
Julie Olson, Councilor			•
David Madore, Councilor			

Bargain and Sale Deed Serial #: 186583-000

Project: Misc. Surplus Property

CRP #: 11360

STATE OF WASHINGTON

COUNTY OF CLARK	•
On this 5th day of Junuary	, 20 <u>lb</u> , before me personally appeared
Marc Boldt	, to me known to be the duly elected, qualified and
• • • • • • • • • • • • • • • • • • • •	bunty, Washington, who executed the foregoing ment to be the free and voluntary act and deed o
	es therein mentioned, and on oath stated tha
•	aid instrument by resolution of the Board of County
Councilors of Clark County and that the se	al affixed is the official seal of Glark County.
Dated: 1/5/16	Rebecce Li Tilton
•	Notary Public in and for the State of WA
	Residing at Van Couver
REBECCAL TILTON	Residing at Van Couver My commission expires: 4/26/17

REBECCA L. TILTON **NOTARY PUBLIC STATE OF WASHINGTON** 



WASHINGTON

Superior service that is responsive and cost justified

PUBLIC WORKS
COUNTY SURVEYOR'S OFFICE


# EXHIBIT "A" SALMON CREEK INTERCHANGE – CRP # 330322 MILLER PAINT CO, INC REMAINDER PARCEL

A parcel of land lying in the northwest quarter of Section 26, Township 3 North, Range 1 East of the Willamette Meridian in Clark County, Washington, being more particularly described as follows:

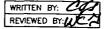
All that portion of that parcel described in that Bargain and Sale Deed to Miller Paint Co, Inc., an Oregon corporation, recorded November 19, 2002 under Auditor's file No. # 3544260, records of Clark County, Washington, listed as Serial No. 186583-000, except that portion thereof lying northerly of the following described line:

Beginning at a point on the easterly line of said parcel, said point being 47.00 feet westerly of, when measured at right angles to the centerline of Northeast 20th Avenue, as described in Exhibit "B", attached, at Engineers' station 27+74.26; thence to a point 61.23 feet southerly of, when measured at right angles to the centerline of Northeast 139th Street, as described in Exhibit "C", attached, at Engineers' station 61+81.95; thence to a point 61.76 feet southerly of, when measured at right angles to the centerline of said Northeast 139th Street at station 61+50.49; thence from a tangent which bears North 89d35'03" West along the arc of a 754.50 foot radius curve left through a central angle of 10°09'49" a distance of 133.84 feet, more or less, to a point on the west line of said parcel, and there terminating, all in Clark County, Washington.

This description contains 0.64 acres as calculated by the double meridian distance method.



Remainder-149.doc





WASHINGTON

Superior service that is responsive and cost justified


PUBLIC WORKS
COUNTY SURVEYOR'S OFFICE

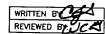
## EXHIBIT "B" NE 20th AVENUE CENTERLINE DESCRIPTION CRP #330322

A strip of land of varying width lying in Sections 23 and 26, Township 3 North, Range 1 East of the Willamette Meridian, the centerline of said strip being more particularly described as follows:

Beginning at the centerline intersection point of Northeast 134th Street and Northeast 20 Avenue, said point bears South 1°38'08" West 1330.00 feet from a brass cap marking the north quarter corner of Section 26, Township 3 North, Range 1 East, Willamette Meridian and is designated as Engineers' station 15+34.57; thence North 1°38'08" East 1330.00 feet to said brass cap; thence North 1°37'42" East 1318.59 feet along the center section line of Section 23, said Township and Range, to a point that bears South 1°37'42" West 3936.65 feet from an aluminum cap marking the north quarter corner of said Section 23, and there terminating, all in Clark County, Washington.

Bearings are based on the east line of the southwest quarter of Section 23, Township 3 North, Range 1 East, WM as being North 1°37'42" East, based on the Washington State Plane Coordinate System, South Zone, NAD83(91) per information provided by WSDOT.







CLARK COUNTY WASHINGTON

Superior service that is responsive and cost justified


PUBLIC WORKS
COUNTY SURVEYOR'S OFFICE

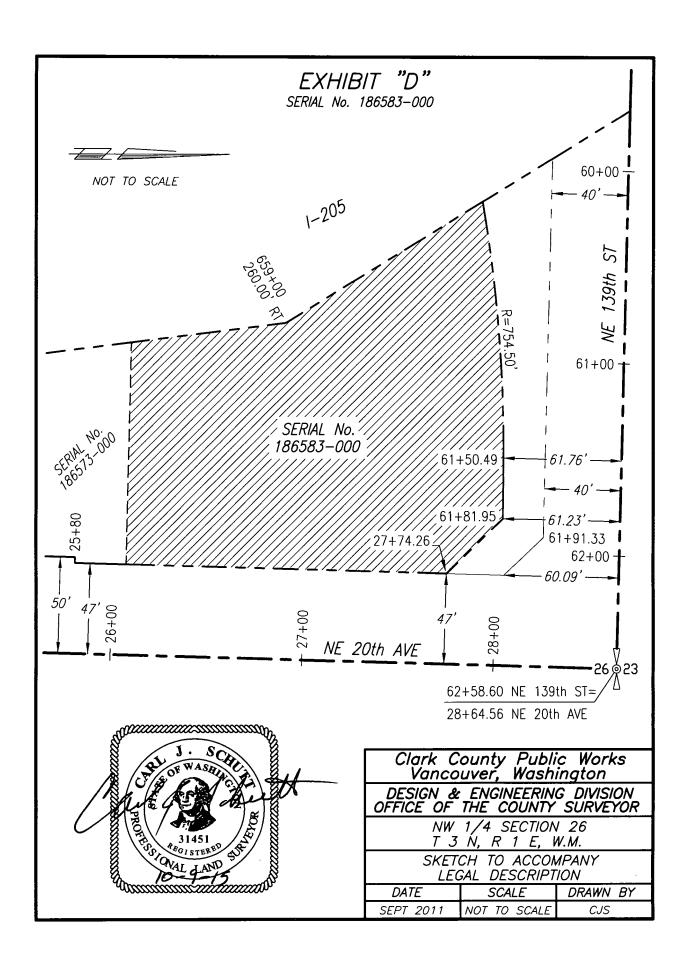
## EXHIBIT "C" NE 139th STREET CENTERLINE DESCRIPTION CRP #330322

A strip of land lying in Sections 22, 23, 26, and 27, Township 3 North, Range 1 East of the Willamette Meridian, the centerline of said strip being more particularly described as follows:

Beginning at an aluminum cap marking the south quarter corner of Section 22, Township 3 North, Range 1 East, W.M., said point being designated as Engineer's station 10+00.00; thence South 88°50′51" East 2631.78 feet to a brass cap marking the southeast corner of said Section 22; thence South 88°37′08" East 2626.82 feet to a brass cap marking the south quarter corner of Section 23, Township 3 North, Range 1 East, W.M.; thence South 88°44′49" East 2628.76 feet to a brass cap marking the southeast corner of said Section 23, and there terminating, all in Clark County, Washington.

Bearings are based on the south line of the southeast quarter of Section 22, Township 3 North, Range 1 East, WM as being South 88°50′51" East, based on the Washington State Plane Coordinate System, South Zone, NAD83(91) per information provided by WSDOT.





#### Exhibit "E"

- 1. Taxes for the current year and future years.
- 2. Assessments, if any, levied by Clark Regional Wastewater District.
- 3. Unrecorded leaseholds, if any; rights of vendors and holders of security interests on personal property installed upon the land; and right of tenants to remove trade fixtures at the expiration of the term.
- 4. Relinquishments of all existing, future or potential easements for access, light, view and air, and all rights of ingress, egress and regress to, from and between the land and the highway or highways constructed on lands condemned by proceeding under Clark County Superior Court by State of Washington as Cause No. 49745, records of Clark County, Washington.
- 5. Relinquishment of all easements existing, future or potential, for access, light, view and air, and all rights of ingress, egress and regress to, from and between the land and the highway or highways to be constructed on land conveyed by deed to State of Washington recorded September 15, 1953 as Auditor's File No. G 133202, records of Clark County, Washington.
- 6. Relinquishment of all easements existing, future or potential, for access, light, view and air, and all rights of ingress, egress and regress to, from and between the land and the highway or highways to be constructed on land conveyed by deed to State of Washington recorded September 15, 1953 as Auditor's File No. G 562055, records of Clark County, Washington.
- 7. Easement to State of Washington for drainage purposes recorded October 5, 1970 as Auditor's File No. G 562056 and assigned to Clark County by Auditor's File No. 7712300178, records of Clark County, Washington.
- 8. Covenant running with the land imposed by instruments recorded under Auditor's File Nos. 9709290298 and 9709290299, records of Clark County, Washington.
- 9. A Joint Access Covenant running with the land imposed by instrument recorded under Auditor's File No. 9712180187, records of Clark County, Washington.
- 10. Easement to Public Utility District No. 1 of Clark County for Electric transmission and distribution recorded November 16, 1999 as Auditor's File No. 3170032, records of Clark County, Washington.
- 11. Matters set forth by survey recorded January 26, 2001 as Book 34 Page 177 of surveys, records of Clark County, Washington.
- 12. Matters set forth by survey recorded January 26, 2001 as Book 47 Page 170 of surveys, records of Clark County, Washington.
- 13. Agreement regarding easement agreement for Bioswale recorded June 24, 2002 as Auditor's File No. 3480812, records of Clark County, Washington.
- 14. Agreement regarding easements recorded June 24, 2002 as Auditor's File No. 3480813 and amended as Auditor's File No. 4884973, records of Clark County, Washington.

N:\CIP\NON-PROJECT\REAL PROPERTY\PROPERTY MANAGEMENT\SURPLUS PROPERTY DISPOSAL\LIFE PROPERTIES  $186583-000\$ \B&S DEED.DOCX

- 15. Matters set forth by survey recorded October 7, 2009 as Book 60 Page 74 of surveys, records of Clark County, Washington.
- 16. Relinquishment of all easements existing, future or potential, for access, light, view and air, and all rights of ingress, egress and regress to, from and between the land and the highway or highways to be constructed on land conveyed by deed to State of Washington recorded August 23, 2012 as Auditor's File No. 4885053, records of Clark County, Washington.
- 17. Reservations and other matters contained in deed recorded August 23, 2012 as Auditor's File No. 4885053, records of Clark County, Washington.
- 18. Easement to State of Washington, Department of Transportation recorded September 21, 2015 as Auditor's File No. 5215045, records of Clark County, Washington.



#### CLARK COUNTY STAFF REPORT

**DEPARTMENT:** Public Works / Engineering & Construction Division / Real Property Services DATE: January 5, 2016 REQUESTED ACTION: Declare county property surplus and execute and approve a Bargain and Sale Deed for the sale to Life Properties, LLC, for the amount of \$700,000.00; Tax parcel number 186583-000 (Miller Paint property). \_\_\_\_ Hearing \_\_\_\_ County Manager X Consent **PUBLIC WORKS GOALS:** Provide safe and efficient transportation systems in Clark County Create and maintain a vibrant system of parks, trails and green spaces ○ Continue responsible stewardship of public funds Promote family-wage job creation and economic development to support a thriving community

Maintain a healthy, desirable quality of life Maintain a healthy, desirable quality of life Increase partnerships and foster an engaged, informed community Cultivate a nimble, responsive work force

#### **BACKGROUND**

This .64 acre property, zoned GC (commercial districts), is at the southwest corner of NE 139th Street and NE 20th Avenue, (Tax Parcel Nos. 186583-000). This parcel is the remainder after Salmon Creek Interchange Project, County Road Project (CRP) 330322. The adjoining property owner has contacted staff requesting to purchase this parcel for \$700,000.00. The property appraised at \$775,000 and Life Properties, LLC has first right of refusal. Additional costs to market, auction, and staff time correspond with the reduction in value.

#### **COUNCIL POLICY IMPLICATIONS**

Make Public Works a great place to work

The proceeds from the sale will be returned to the road fund. Sale is pursuant to County Property Management Code 2.33A.120.

#### ADMINISTRATIVE POLICY IMPLICATIONS

None.

#### **COMMUNITY OUTREACH**

Life Properties, LLC has first right of refusal through property negotiations.

#### **BUDGET IMPLICATIONS**

YES	NO	
X		Action falls within existing budget capacity.
	X	Action falls within existing budget capacity but requires a change of purpose within
		existing appropriation
	X	Additional budget capacity is necessary and will be requested at the next supplemental. If YES, please complete the budget impact statement. If YES, this action will be referred to the county council with a recommendation from the county
		manager.

#### **BUDGET DETAILS**

Local Fund Dollar Amount	
Grant Fund Dollar Amount	
Account	Road Fund
Company Name	

#### DISTRIBUTION:

Board staff will post all staff reports to The Grid. http://www.clark.wa.gov/thegrid/

ZIVVL/AVILY	(Malyn Veniso der
Tom Grange, P.E.	Heath H. Henderson, PE
Engineering & Construction Division Manager	Public Works Director/County Enginee

#SR_005-16	
•	
PPROVED:	
ark McCauley, Acting County Manager	

#### FISCAL IMPACT ATTACHMENT

Daw	4 F.	Narra		F	مشما	4: ~ ~	٠.
	1 1 2	NAPE 2	94 I V C.	r.xii	12112		

I.A - Explanation of what the request does that has fiscal impact and the assumptions for developing revenue and costing information.

Money received from the sale of these properties will be deposited back into the road fund. The property is being marketed pursuant to County Code CCC233A.180(13).

Part II: Estimated Revenues	and the second second			S	Frank of artist	
	Current B	iennium	Next B	iennium	Second l	Biennium
Fund Number / Title	RF	Total	RF	Total	RF	Total
Road Fund/1012	\$700,000	\$700,000		\$0		\$0
		\$0		\$0		\$0
		\$0		\$0		\$0
		\$0		\$0		\$0
Total:	\$700,000	\$700,000	\$0	\$0	\$0	\$0

II.A -	Describe	the type of	revenue (	grant,	fees, e	tc.)
--------	----------	-------------	-----------	--------	---------	------

	nated		

III.A - Expenditures summed up

			Current Biennium		Next Biennium		Second Biennium	
Fund Number / Title	FTE's	RF	Total	RF	Total	RF	Total	
			\$0		\$0		\$0	
			\$0		\$0		\$0	
			\$0		\$0		\$0	
			\$0		\$0		\$0	
	Total:	\$0	\$0	\$0	\$0	\$0	\$0	

III.B = Expenditure by object category

	Current 1	urrent Biennium Next		iennium	Second Biennium	
Fund Number / Title	RF	Total	RF	Total	RF	Total
Salary/Benefits		\$0		\$0		\$0
Contractual		\$0		\$0		\$0
Supplies		\$0		\$0		\$0
Travel	_	\$0		\$0		\$0
Other controllables		\$0		\$0		\$0
Capital Outlays		\$0		\$0		\$0
Inter-fund Transfers		\$0		\$0		\$0
Debt Service		\$0		\$0		\$0
Total:	\$0	\$0	\$0	\$0	\$0	\$0

### CLARK COUNTY, WASHINGTON RESOLUTION NO. 2016-01-09

WHEREAS, the Board of County Councilors, Clark County, WA is in regular session this

#### IN THE MATTER OF EXECUTION OF BARGAIN AND SALE DEED FROM CLARK COUTY

20110

-th

5 day of SUNUAVY	, <del>2015,</del> and	
WHEREAS, it appears	n the best interest of Clark County the following is hereby exe	ecuted:
<u>Document</u> Bargain and Sale Deed	Data  FROM: Clark County, Washington TO: Life Properties, LLC CONSIDERATION: \$700,000.00	·
NOW THEREFORE, document(s) be recorded and filed.	T IS HEREBY RESOLVED that the hereinabove men	ntioned
· IT IS FURTHER RESO	.VED that copies of this resolution be filed with the County A	Auditor,
County Engineer, and in the records of	e County Councilors.	
ATTEST:  Clerk of the Board	BOARD OF COUNTY COUNCIL CLARK COUNTY, WASHINGTON  Marc Boldt, Chair  Jeanne E. Stewart, Councilor  Julie Olson, Councilor  David Madore, Councilor	
	Tom Mielke, Councilor	

After recording return to: Life Properties, LLC Attn: Paul Reed 13712 NE 20th Ave., Ste. A Vancouver, WA 98686

Document Title: Bargain and Sale Deed Grantor: Clark County, Washington

Grantee: Life Properties, LLC

Tom Mielke, Councilor

Legal Description: #90 Sec 26 T3N R1E WM

Serial #: 186583-000

Project: Misc. Surplus Property/ CRP #: 11360

#### **BARGAIN AND SALE DEED**

THE GRANTOR, CLARK COUNTY, WASHINGTON, a political subdivision of the State of Washington, for and in consideration of Seven Hundred Thousand and No/100 Dollars (\$700,000.00), in hand paid bargains, sells, and conveys to LIFE PROPERTIES, LLC, a Washington limited liability company, Grantee the following described real estate, situated in the County of Clark, State of Washington:

### SEE LEGAL DESCRIPTION ATTACHED HERETO, WHICH BY THIS REFERENCE, IS INCORPORATED HEREIN

"SUBJECT TO the encumbrances, exceptions, easements, restrictions and reservations set forth in **Exhibit E**, which is attached hereto and made a part hereof by this reference."

The Grantor for itself and for its successors in interest does by these presents expressly limit the covenants of the deed to those herein expressed, and excludes all covenants arising or to arise by statutory or other implications.

Dated this 5 <sup>th</sup> day of Junuari	1, 20 1/e.		GTG
BOARD OF COUNTY COUNCIL CLARK COUNTY, WASHINGTON	U		
Marc Beldt, Chair			
Jeanne E. Stewart, Councilor			Contract Con
Julie Olson, Councilor			
David Madore, Councilor		·	

Bargain and Sale Deed Serial #: 186583-000

**Project: Misc. Surplus Property** 

CRP #: 11360

STATE OF WASHINGTON

COUNTY OF CLARK	·
On this 5th day of Junuary	, 20 <u>lb</u> , before me personally appeared
Marc Boldt	to me known to be the duly elected, qualified and
	County, Washington, who executed the foregoing trument to be the free and voluntary act and deed o
	poses therein mentioned, and on oath stated that e said instrument by resolution of the Board of County
	seal affixed is the official seal of Clark County.
Dated: 1/5/16	Rebecce Lighton
	Notary Public in and for the State of WA Residing at Van Couver
REBECCA L TILTON	My commission expires: 4/26/17

REBECCA L. TILTON
NOTARY PUBLIC
STATE OF WASHINGTON
COMMISSION EXPIRES
APRIL 26, 2017



WASHINGTON

Superior service that is responsive and cost justified

PUBLIC WORKS
COUNTY SURVEYOR'S OFFICE


# EXHIBIT "A" SALMON CREEK INTERCHANGE – CRP # 330322 MILLER PAINT CO, INC REMAINDER PARCEL

A parcel of land lying in the northwest quarter of Section 26, Township 3 North, Range 1 East of the Willamette Meridian in Clark County, Washington, being more particularly described as follows:

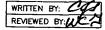
All that portion of that parcel described in that Bargain and Sale Deed to Miller Paint Co, Inc., an Oregon corporation, recorded November 19, 2002 under Auditor's file No. # 3544260, records of Clark County, Washington, listed as Serial No. 186583-000, except that portion thereof lying northerly of the following described line:

Beginning at a point on the easterly line of said parcel, said point being 47.00 feet westerly of, when measured at right angles to the centerline of Northeast 20th Avenue, as described in Exhibit "B", attached, at Engineers' station 27+74.26; thence to a point 61.23 feet southerly of, when measured at right angles to the centerline of Northeast 139th Street, as described in Exhibit "C", attached, at Engineers' station 61+81.95; thence to a point 61.76 feet southerly of, when measured at right angles to the centerline of said Northeast 139th Street at station 61+50.49; thence from a tangent which bears North 89d35'03" West along the arc of a 754.50 foot radius curve left through a central angle of 10°09'49" a distance of 133.84 feet, more or less, to a point on the west line of said parcel, and there terminating, all in Clark County, Washington.

This description contains 0.64 acres as calculated by the double meridian distance method.



Remainder-149.doc





WASHINGTON

Superior service that is responsive and cost justified


PUBLIC WORKS
COUNTY SURVEYOR'S OFFICE

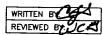
## EXHIBIT "B" NE 20th AVENUE CENTERLINE DESCRIPTION CRP #330322

A strip of land of varying width lying in Sections 23 and 26, Township 3 North, Range 1 East of the Willamette Meridian, the centerline of said strip being more particularly described as follows:

Beginning at the centerline intersection point of Northeast 134th Street and Northeast 20 Avenue, said point bears South 1°38'08" West 1330.00 feet from a brass cap marking the north quarter corner of Section 26, Township 3 North, Range 1 East, Willamette Meridian and is designated as Engineers' station 15+34.57; thence North 1°38'08" East 1330.00 feet to said brass cap; thence North 1°37'42" East 1318.59 feet along the center section line of Section 23, said Township and Range, to a point that bears South 1°37'42" West 3936.65 feet from an aluminum cap marking the north quarter corner of said Section 23, and there terminating, all in Clark County, Washington.

Bearings are based on the east line of the southwest quarter of Section 23, Township 3 North, Range 1 East, WM as being North 1°37'42" East, based on the Washington State Plane Coordinate System, South Zone, NAD83(91) per information provided by WSDOT.







WASHINGTON

Superior service that is responsive and cost justified


PUBLIC WORKS
COUNTY SURVEYOR'S OFFICE

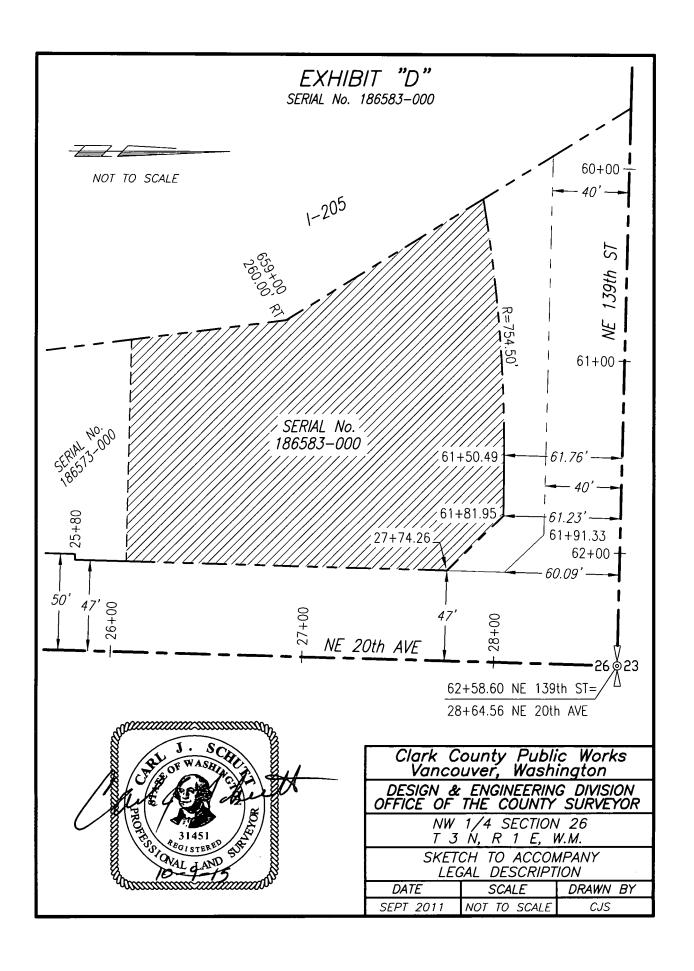
## EXHIBIT "C" NE 139th STREET CENTERLINE DESCRIPTION CRP #330322

A strip of land lying in Sections 22, 23, 26, and 27, Township 3 North, Range 1 East of the Willamette Meridian, the centerline of said strip being more particularly described as follows:

Beginning at an aluminum cap marking the south quarter corner of Section 22, Township 3 North, Range 1 East, W.M., said point being designated as Engineer's station 10+00.00; thence South 88°50'51" East 2631.78 feet to a brass cap marking the southeast corner of said Section 22; thence South 88°37'08" East 2626.82 feet to a brass cap marking the south quarter corner of Section 23, Township 3 North, Range 1 East, W.M.; thence South 88°44'49" East 2628.76 feet to a brass cap marking the southeast corner of said Section 23, and there terminating, all in Clark County, Washington.

Bearings are based on the south line of the southeast quarter of Section 22, Township 3 North, Range 1 East, WM as being South 88°50′51" East, based on the Washington State Plane Coordinate System, South Zone, NAD83(91) per information provided by WSDOT.





#### Exhibit "E"

- 1. Taxes for the current year and future years.
- 2. Assessments, if any, levied by Clark Regional Wastewater District.
- 3. Unrecorded leaseholds, if any; rights of vendors and holders of security interests on personal property installed upon the land; and right of tenants to remove trade fixtures at the expiration of the term.
- 4. Relinquishments of all existing, future or potential easements for access, light, view and air, and all rights of ingress, egress and regress to, from and between the land and the highway or highways constructed on lands condemned by proceeding under Clark County Superior Court by State of Washington as Cause No. 49745, records of Clark County, Washington.
- 5. Relinquishment of all easements existing, future or potential, for access, light, view and air, and all rights of ingress, egress and regress to, from and between the land and the highway or highways to be constructed on land conveyed by deed to State of Washington recorded September 15, 1953 as Auditor's File No. G 133202, records of Clark County, Washington.
- 6. Relinquishment of all easements existing, future or potential, for access, light, view and air, and all rights of ingress, egress and regress to, from and between the land and the highway or highways to be constructed on land conveyed by deed to State of Washington recorded September 15, 1953 as Auditor's File No. G 562055, records of Clark County, Washington.
- 7. Easement to State of Washington for drainage purposes recorded October 5, 1970 as Auditor's File No. G 562056 and assigned to Clark County by Auditor's File No. 7712300178, records of Clark County, Washington.
- 8. Covenant running with the land imposed by instruments recorded under Auditor's File Nos. 9709290298 and 9709290299, records of Clark County, Washington.
- 9. A Joint Access Covenant running with the land imposed by instrument recorded under Auditor's File No. 9712180187, records of Clark County, Washington.
- 10. Easement to Public Utility District No. 1 of Clark County for Electric transmission and distribution recorded November 16; 1999 as Auditor's File No. 3170032, records of Clark County, Washington.
- 11. Matters set forth by survey recorded January 26, 2001 as Book 34 Page 177 of surveys, records of Clark County, Washington.
- 12. Matters set forth by survey recorded January 26, 2001 as Book 47 Page 170 of surveys, records of Clark County, Washington.
- 13. Agreement regarding easement agreement for Bioswale recorded June 24, 2002 as Auditor's File No. 3480812, records of Clark County, Washington.
- 14. Agreement regarding easements recorded June 24, 2002 as Auditor's File No. 3480813 and amended as Auditor's File No. 4884973, records of Clark County, Washington.

N:\CIP\NON-PROJECT\REAL PROPERTY\PROPERTY MANAGEMENT\SURPLUS PROPERTY DISPOSAL\LIFE PROPERTIES 186583-000\B&S DEED.DOCX

- 15. Matters set forth by survey recorded October 7, 2009 as Book 60 Page 74 of surveys, records of Clark County, Washington.
- 16. Relinquishment of all easements existing, future or potential, for access, light, view and air, and all rights of ingress, egress and regress to, from and between the land and the highway or highways to be constructed on land conveyed by deed to State of Washington recorded August 23, 2012 as Auditor's File No. 4885053, records of Clark County, Washington.
- 17. Reservations and other matters contained in deed recorded August 23, 2012 as Auditor's File No. 4885053, records of Clark County, Washington.
- 18. Easement to State of Washington, Department of Transportation recorded September 21, 2015 as Auditor's File No. 5215045, records of Clark County, Washington.