# **CLARK COUNTY** STAFF REPORT

DEPARTMENT:	Public Works/Engineering & Construction Division/Real Property Services		
DATE:	September 27, 2016		
REQUESTED ACTION:	Execute and approve a Utility Easement to Public Utility District No. 1 of Clark County, across portions of NE 119th Street Right-of-Way adjacent to tax parcel numbers 198869-000; 198854-000; 198823-000; 198901-000; 198808-000; 198830-005; 198830-000; 198821-000; 198894-000; 198893-000; 198980-000; 986035-928; 986035-929; 986035-930; 986035-931; 198857-000; 198802-000; 198976-000; 198859-000; 198813-000; 198809-000; 198938000; 198863-000; 198810-000; 198833-000; 198832-000; 198811-000.		
	X Consent Hearing County Manager		

# **PUBLIC WORKS GOALS:**

- Provide safe and efficient transportation systems in Clark County
- Create and maintain a vibrant system of parks, trails and green spaces
- Continue responsible stewardship of public funds
   Promote family-wage job creation and economic development to support a thriving community

Maintain a healthy, desirable quality of life

- Increase partnerships and foster an engaged, informed community
- Cultivate a nimble, responsive work force
- Make Public Works a great place to work

# BACKGROUND

The NE 119th Street (NE 50th Ave to 72nd Ave) Road Project, CRP 333122, requires Public Utility District No. 1 of Clark County (CPU) to relocate several of their poles and service equipment. These were located within easements that CPU had previously acquired from private land owners.

# COUNCIL POLICY IMPLICATIONS

None. It has been our policy to accommodate utilities whenever possible.

# ADMINISTRATIVE POLICY IMPLICATIONS

None.

# **COMMUNITY OUTREACH**

This project has been involved in a public outreach program that included two meetings with the Pleasant Highland Neighborhood Association. It was also discussed at the open house for the NE 119th Street/NE 50th Street intersection project and is listed on the county website.

# **BUDGET IMPLICATIONS**

YES	NO		
Х		Action falls within existing budget capacity.	
	X	Action falls within existing budget capacity but requires a change of purpose within existing appropriation	
	X Additional budget capacity is necessary and will be requested at the next supp If YES, please complete the budget impact statement. If YES, this action will referred to the county council with a recommendation from the county mana-		

N:\CIP\PROJECTS\333122-NE119THST-50TH-TO-72ND\REAL PROPERTY\MISC\PUD ESMT\STAFF REPORT.DOC

PW16-111

# **BUDGET DETAILS**

Local Fund Dollar Amount		
Grant Fund Dollar Amount		
Account	Road Fund	
Company Name	mpany Name Public Utility District No. 1 of Clark County	

### DISTRIBUTION:

Board staff will post all staff reports to The Grid. <u>http://www.clark.wa.gov/thegrid/</u> Please call Paulette Matison at ext. 4975 when signed for pick up.

Attachments: Easement, Resolution

Tom Grange, P.E. Engineering & Construction Division Manager

**APPROVED:** CLARK COUNTY, WASHINGTON

BOARD OF COUNTY COUNCILORS

Sept. 27, 2016 SR 205-16 DATE: SR#

APPROVED: \_\_\_\_\_ Mark McCauley, County Manager

DATE: \_\_\_\_\_

Heath H. Henderson, P.E. Public Works Director/County Engineer



N:\CIP\PROJECTS\333122-NE119THST-50TH-TO-72ND\REAL PROPERTY\MISC\PUD ESMT\STAFF REPORT.DOC

# CLARK COUNTY, WASHINGTON RESOLUTION NO. 2016-09-12

IN THE MATTER OF EXECUTION OF EASEMENT AND RIGHT OF WAY UTILITY EASEMENT FROM CLARK COUNTY

WHEREAS, the Board of County Councilors, Clark County, WA is in regular session this , 2016, and day of

WHEREAS, it appears in the best interest of Clark County the following is hereby executed:

Document Easement and Right of Way Utility Easement 

 Data

 FROM:
 Clark County, Washington

 TO:
 Public Utility District No. 1 of Clark County

 CONSIDERATION:
 Mutual Benefits

NOW THEREFORE, IT IS HEREBY RESOLVED that the hereinabove mentioned document(s) be recorded and filed.

IT IS FURTHER RESOLVED that copies of this resolution be filed with the County Auditor,

County Engineer, and in the records of the County Councilors.

BOARD OF COUNTY COUNCILORS CLARK COUNTY, WASHINGTON

Marc Boldt, Chair

ATTEST: Jeanne E. Stewart, Councilor Julie Olson, Councilor the Board David Madore, Councilor Tom Mielke, Councilor 1111111

RETURN ADDRESS: Clark Public Utilities Attn: ROW Dept. P.O. Box 8900 Vancouver, WA 98668

Document: Utility Easement Grantor: Clark County, Washington PUD No. 1 of Clark County Grantee: Legal Desc.: Portions of the North side of NE 119th St Right of Way in the SE 1/4 & SW 1/4 of Section 30, Twp. 3N, R2E WM With In County ROW Adjacent to: 198869-000, 198854-000, 198823-000, Serial No. 198901-000, 198808-000, 198830-005, 198830-000, 198821-000, 198894-000, 198893-000, 198980-000, 986035-928, 986035-929, 986035-930, 986035-931, 198857-000, 198802-000, 198976-000, 198859-000, 198813-000, 198809-000, 198938-000, 198863-000, 198810-000, 198833-000, 198832-000, 198811-000 Geo No. 3230330, 3230320, 3230230, 3230223 Engineer: Pilling RIO/WO: 403669

# EASEMENT AND RIGHT OF WAY UTILITY EASEMENT

The GRANTOR, CLARK COUNTY WASHINGTON, a political subdivision of the State of Washington, for and in consideration of mutual benefits hereby acknowledged, does grant and convey to PUBLIC UTILITY DISTRICT NO. 1 OF CLARK COUNTY, a municipal corporation of the state of Washington, GRANTEE, its successors and assigns, including joint users, a non-exclusive, perpetual easement and right of way, six (6) feet in width, together with the right of ingress and egress for the purpose of installing, constructing, erecting, altering, repairing, maintaining and operating thereon and therein an electric system, facilities and appurtenances including communication and service conductors with surface-mounted transformer(s), poles, anchors and appurtenances necessary thereto, together with the right and easement to tap into said facilities to serve adjacent and/or adjoining lands, in, on, over, under and across the lands in Clark County, Washington, described as follows:

As of this date, being a portion of the County right of way on the North side of NE 119th St Adjacent to parcels: 198869-000, 198854-000, 198823-000, 198901-000, 198808-000, 198830-005 198830-000, 198821-000, 198894-000, 198893-000, 198980-000, 986035-928, 986035-929, 986035-930, 986035-931, 198857-000, 198802-000, 198976-000, 198859-000, 198813-000, 198809-000, 198938-000, 198863-000 198810-000, 198833-000, 198832-000, 198811-000 in the SE 1/4 and SW 1/4 of Section 30, Township 3 North, Range 2 East, Willamette Meridian, Clark County, Washington, more particularly described and shown on the attached Exhibits "A" and "B", by this reference made a part hereof.

Upon completion of installation of all facilities, the easement herein granted shall be six (6) feet contiguous with the North right of way line of NE 119th St with reasonable rights of ingress and

The Grantor also covenants to and with the Grantee that Grantor has the right and power to convey an Easement and Right of Way over the tract of lands described herein.

DATED this 27 day of September, 2016

BOARD OF COUNTY COUNCILORS CLARK COUNTY, WASHINGTON

Marc Boldt, Chair

Jeanne E. Stewart, Councilor

Julie Olson, Councilor

David Madore, Councilor

Tom Mielke, Councilor


# A REAL PROPERTY AND A REAL

# STATE OF WASHINGTON

COUNTY OF CLARK

On this 27th day of September	_, 20 <u>16</u> , before me personally
appeared MARC BOUDT,	
and, to me	e known to be the duly elected,
qualified and acting County Councilors(s) of Clark	County, Washington, who executed
the foregoing instrument, and acknowledged sa	id instrument to be the free and
voluntary act and deed of Clark County, for the use	es and purposes therein mentioned,
and on oath stated that he/she/they is/are author	ized to execute said instrument by
resolution of the Board of County Councilors of Clar	k County and that the seal affixed is
the official seal of Clark County.	1

9/27/16 Dated



Rebecce V.

Notary Public in and for the State of WA Residing at VanCouver, WA My commission expires:

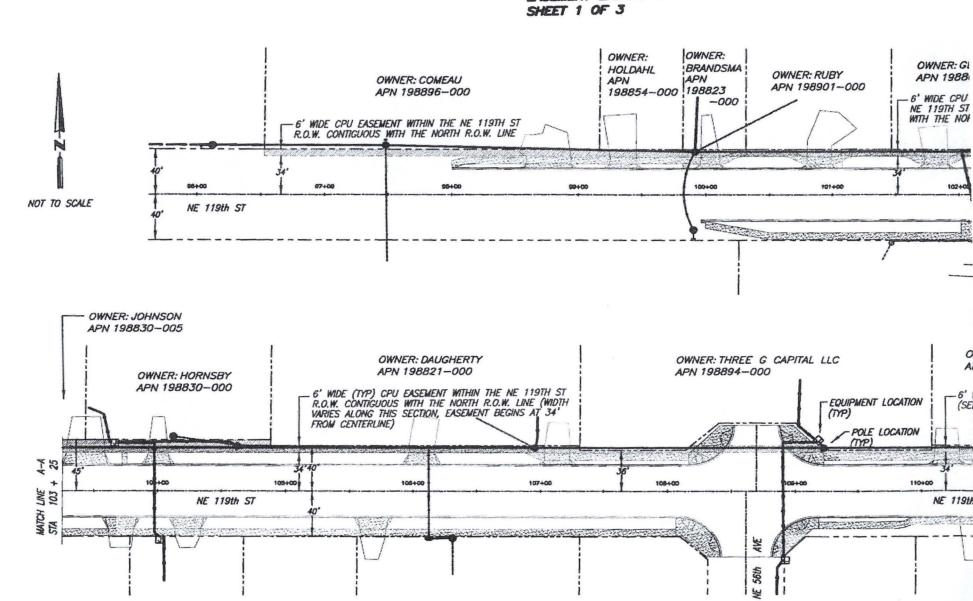
# EXHIBIT "A"

# Easement Description:

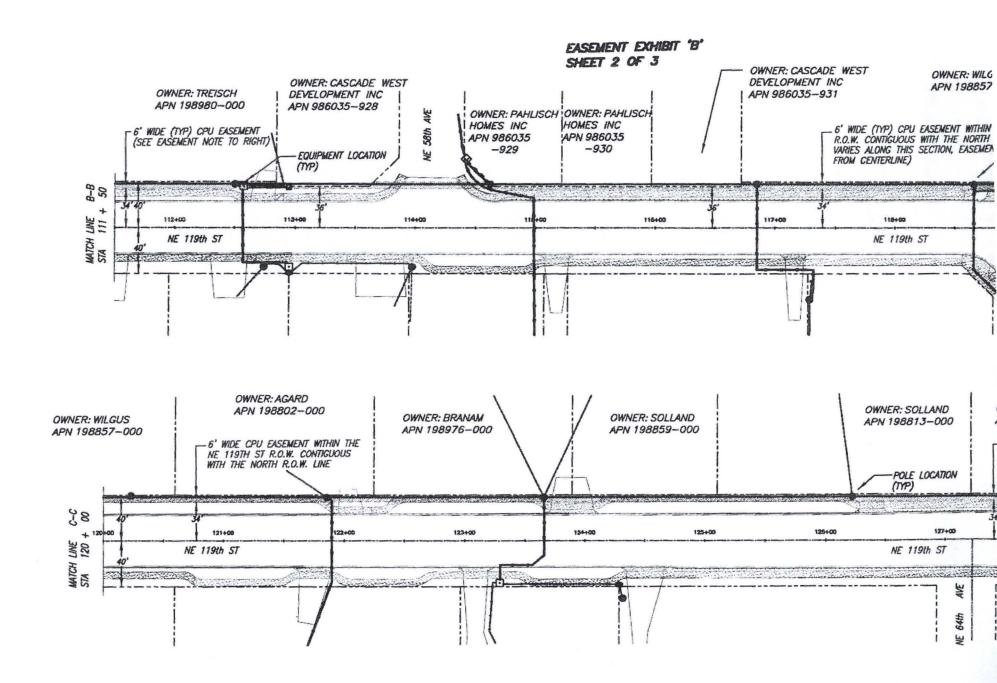
An easement 6 feet wide being the North 6' of the NE 119th St right of way for electrical facilities as placed between 5112 NE 119th St and 6700 NE 119th St adjacent to the listed properties with the general location shown on Exhibit "B", said easement herein granted shall have reasonable rights of ingress and egress for the purposes above stated.

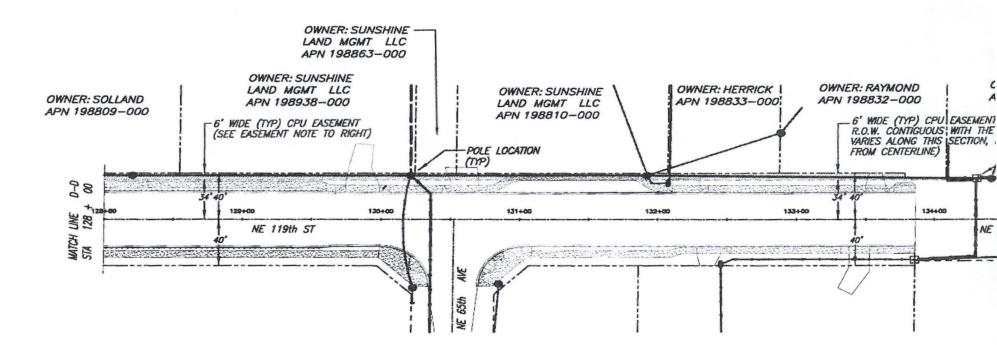
## **Adjacent Properties:**

APN 198896-000 - known as 5112 NE 119th St APN 198854-000 - known as 5208 NE 119th St APN 198823-000 - known as 5216 NE 119th St APN 198901-000 - known as 5218 NE 119th St APN 198808-000 - known as 5308 NE 119th St APN 198830-005 - known as 5432 NE 119th St APN 198830-000 - known as 5402 NE 119th St APN 198821-000 - known as 5500 NE 119th St APN 198894-000 - known as 5608 NE 119th St APN 198893-000 - known as 5612 NE 119th St APN 198980-000 - known as 5708 NE 119th St APN 986035-928 - known as 11900 NE 58th Ave APN 986035-929 - known as 5801 NE 120th St APN 986035-930 - known as 5805 NE 120th St APN 986035-931 - known as 5809 NE 120th St APN 198857-000 - known as 6006 NE 119th St APN 198802-000 - known as 6102 NE 119th St APN 198976-000 - known as 6202 NE 119th St APN 198859-000 - known as 6210 NE 119th St APN 198813-000 - known as 6300 NE 119th St APN 198809-000 – No County address assigned



EASEMENT EXHIBIT 'B'





EASEMENT EXHIBIT 'B' SHEET 3 OF 3