CLARK COUNTY STAFF REPORT

DEPARTMENT:	Public Works/Engineering & Construction Division/Real Property Services			
DATE:	October 18, 2016			
REQUESTED ACTION:	Execute and approve a Quit Claim Deed and approve the County Manager to execute and approve a Memorandum of Understanding for the NE 119th St (NE 50th Ave to NE 72nd Ave) Road Project. Tax parcel numbers 199086-002 and 199236-000.			
	X Consent — Hearing — County Manager			
Continue responsible stewards	portation systems in Clark County system of parks, trails and green spaces hip of public funds ion and economic development to support a thriving community			

BACKGROUND

The NE 119th Street road project will construct a new roadway from NE 50th Ave to NE 72nd Ave (CRP #333122). This project is the fourth segment along NE 119th Street and will improve the section of roadway left unimproved between two other NE 119th Street construction projects. These 166,399 sq. ft. parcels were purchased by the parks department in 2010 (Parks District 8) using PIF funds and zoned R1-6, low density residential. A portion of these parcels are now needed for the NE 119th Street road project and the funds will be deposited into the parks combined acquisition and development fund. The acquisition price was based on an appraisal.

COUNCIL POLICY IMPLICATIONS

☐ Cultivate a nimble, responsive work force ☐ Make Public Works a great place to work

None. Funds for the roadway land purchases (\$29,600) are included in the 2016-2021 Transportation Improvement Program and the 2016 Annual Construction Program.

ADMINISTRATIVE POLICY IMPLICATIONS

☐ Increase partnerships and foster an engaged, informed community

None.

COMMUNITY OUTREACH

This project has been involved in a public outreach program that included two meetings with the Pleasant Highland Neighborhood Association. It was also discussed at the open house for the NE 119th Street/NE 50th Street intersection project and is listed on the county website.

BUDGET IMPLICATIONS

YES	NO	
X Actio		Action falls within existing budget capacity.
	X	Action falls within existing budget capacity but requires a change of purpose within existing appropriation
	X	Additional budget capacity is necessary and will be requested at the next supplemental. If YES, please complete the budget impact statement. If YES, this action will be referred to the county council with a recommendation from the county

N:\CIP\PROJECTS\333122-NE119THST-50TH-TO-72ND\REAL PROPERTY\ACQUISITIONS A-Z\PARCEL OWNERS\CC PARKS 199086-002 -101 & 199236 -100\STAFF REPORT 2016.DOC

PW16-123

manao	TOP .	
BUDGET DETAILS		
DODGET DETAIL	3	
Local Fund Dollar Amount	29,600	
Grant Fund Dollar Amount		
Account	Road Fund	
Company Name		
		Ap.
DICTRIBUTION		**
DISTRIBUTION:	all staff remorts to The Crid	http://www.clast.wa.cov/thoorid/
	tte Matison on ext. 4975 when	http://www.clark.wa.gov/thegrid/
Ticase can radict	the Wattsoff off ext. 4773 when i	ready for pick up.
Attachments:		
	solution and Map	
beed, and rec	solution and map	
		,
		1/4/1/1/
		proper
Tom Grange, P.E.		Heath H. Henderson, P.E.
Engineering & Constr	ruction Division Manager	Public Works Director/County Engineer
	1	
/		WIIIIIII.
	n/100	WILL OUNT LIVE
APPROVED: //	1/4	The same of the sa
CLARK COUNTY,	WASHINGTON	NO.
BOARD OF COUN	TY COUNCILORS	HANN IE
DATE: DO f . 1	9,2016	SHING ON THE SHIP OF THE SHIP
DATE: OCT 1	221-16	
SICH		THE SA A WHITTHE
		"MINIMITE
I DDD OTTES		
APPROVED: Mark McCauley, Co		

DATE: __

After recording return document to: Clark County Public Works Real Property Services P.O. Box 9810 Vancouver, WA 98666-9810

Document Title: Quitclaim Deed Grantor: Clark County, Washington Grantee: Clark County, Washington

Legal Description: #3 of Lot 31 & #190 Sec 31 T3N R2E WM

Additional Legal Description is on Page 3 of Document.

Assessor's Tax Parcel Number: 199236-000 (100); 199086-002 (101)

PW16-32

QUITCLAIM DEED

NE 119th St (NE 50th Ave to NE 72nd Ave)

The Grantor, CLARK COUNTY, a political subdivision of the State of Washington, for and in consideration of the sum of Eighteen Thousand Five Hundred and No/100 Dollars (\$18,500.00), and other valuable consideration, convey and quitclaim to CLARK COUNTY, a political subdivision of the State of Washington on behalf of THE PUBLIC OF CLARK COUNTY, Grantee, the following described real property, situated in Clark County, in the State of Washington, to wit:

See Exhibits attached hereto and made a part hereof.

QUITCLAIM DEED	WA COM
Date: 00 . 18, 2016	Strill House of the last of th
Board of County Councilors Clark County, Washington Marc Boldt, Chair	NO LO LO LO LA
Jeanne E. Stewart, Councilor	Approved as to form only Anthony F. Golik Prosecuting Attorney
Julie Olson, Councilor	Signature on File Chris Horne
David Madore, Councilor	
Tom Mielke, Councilor	
STATE OF WASHINGTON	
COUNTY OF CLARK	
On this 18th day of OCtob	, 20 <u>16</u> , before me personally appeared and
acting County Councilors(s) of Cl instrument, and acknowledged said Clark County, for the uses and he/she/they is/are authorized to exec	, to me known to be the duly elected, qualified and ark County, Washington, who executed the foregoing instrument to be the free and voluntary act and deed of purposes therein mentioned, and on oath stated that rute said instrument by resolution of the Board of County the seal affixed is the official seal of Clark County. Notary Public in and for the State of WA
REBECCA L. TILTON NOTARY PUBLIC STATE OF WASHINGTON COMMISSION EXPIRES APRIL 26, 2017	Residing at Vancouver, was My commission expires: 4/26/17



CLARK COUNTY

Superior service that is responsive and cost justified


PUBLIC WORKS
COUNTY SURVEYOR'S OFFICE

EXHIBIT "A" NE 119th STREET – CRP # 333122 CLARK COUNTY PARKS PARCEL

A parcel of land lying in the northwest quarter of Section 31, Township 3 North, Range 2 East of the Willamette Meridian in Clark County, Washington, being more particularly described as follows:

All that portion of that parcel described in that Statutory Warranty Deed to Clark County, a political subdivision of the State of Washington, recorded October 28, 2010 under Auditor's file no. 4711459, records of Clark County, Washington, listed as Serial No. 199086-002 and 199236-000, lying northerly of a line 40.00 feet southerly of, when measured at right angles to the construction centerline of Northeast 119th Street, as described in Exhibit "B", attached, all in Clark County, Washington.

This description contains 5,272 square feet as calculated by the double meridian distance method.



100-101 AQ.doc

REVIEWED BY: MIZ



CLARK COUNTY WASHINGTON


Superior service that is responsive and cost justified

PUBLIC WORKS
COUNTY SURVEYOR'S OFFICE

EXHIBIT "B" CRP # 333122 - N.E. 119th STREET CONSTRUCTION CENTERLINE DESCRIPTION

A strip of land of varying width lying in Sections 30 and 31, Township 3 North, Range 2 East of the Willamette Meridian, the centerline of said strip being more particularly described as follows:

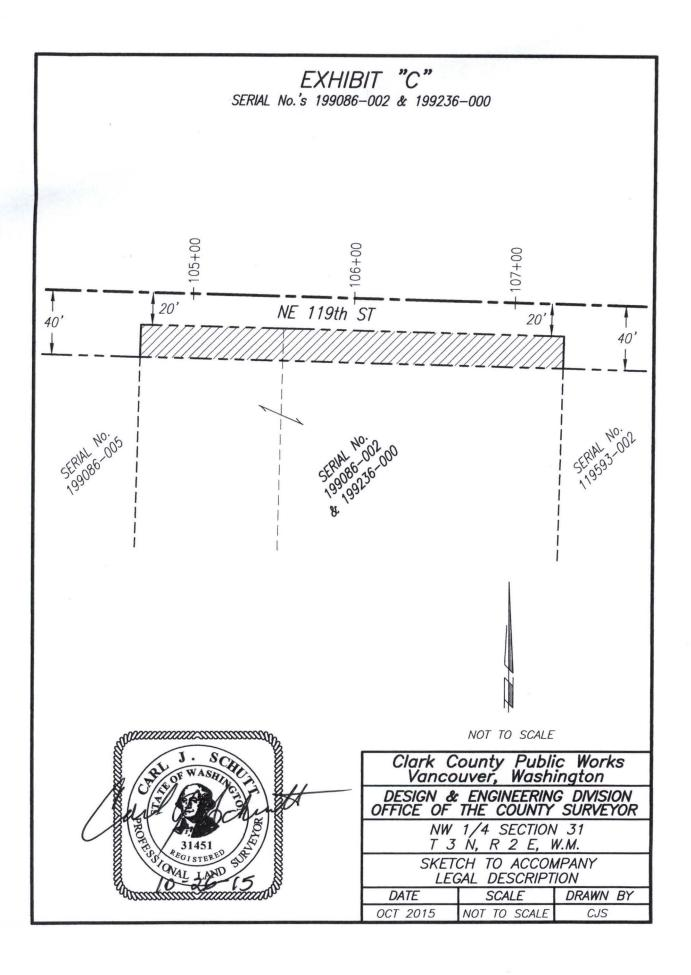
Beginning at a brass cap marking the southwest corner of said Section 30, being designated as Engineers' station 93+21.50; thence South 88°34'02" East 2737.80 feet to a brass cap marking the south quarter corner of Section 30; thence South 88°41'55" East 1348.55 feet; thence along the arc of a 8650.00 foot radius curve left through a central angle of 1°22'47" a distance of 208.30 feet to a point that bears North 88°34'03" West 1096.71 feet from brass cap marking the southeast corner of Section 30, Township 3 North, Range 2 East, Willamette Meridian, and there terminating, all in Clark County, Washington.



333122-CONST CL.doc

REVIEWED BY: TYPE

1300 FRANKLIN STREET • P.O. BOX 9810 • VANCOUVER, WASHINGTON 98666-9810 • http://www.clark.wa.gov (360) 397-6118, EXTENSION 4395 • FAX (360) 759-6046 • TDD (360) 397-6057



After recording return to: Clark County Public Works Real Property Services PO Box 9810 Vancouver, WA 98666-9810

Document Title: Memorandum of Understanding

By and between Clark County, Washington

and Clark County, Washington

Legal Description: #3 of Lot 31 & #190 Sec 31 T3N R2E WM

Serial #: 199236-000 (100); 199086-002 (101)

Project: NE 119th St (NE 50th Ave to NE 72nd Ave) CRP #: 333122 Fed Aid #: STPUS-4430(005)

MEMORANDUM OF UNDERSTANDING

The purpose of this Memorandum of Understanding by and between the Parks department and the Engineering and Construction department of CLARK COUNTY, a political subdivision of the State of Washington is to memorialize the location of the Slope and Drainage Easement and Temporary Construction Easement.

The easement locations are as shown on the legal description attached hereto.

The herein described area will continue to be used for park purposes.

The Parks department will allow county staff, or its agents, reasonable ingress and egress for constructing, installing, reconstructing, repairing, operating and maintaining all necessary slopes necessary slopes and drainage facilities.

The Parks department will allow county staff, or its agents, reasonable ingress and egress for performing work under contract for Clark County, to enter and use the easement area for a construction work area in connection with the construction of the NE 119th Street roadway improvement project for three years from the date of recording.

Consideration: Eleven thousand One Hundred and No/100 Dollars (\$11,100.00).

Clark County, Washington

By: Mark McCauley
County Manager

MEMORANDUM OF UNDERSTANDING

STATE OF WASHINGTON

COUNTY OF CLARK

I certify that I know or have satisfactory evidence that Mark McCauley signed this instrument on oath stated that he is authorized to execute the instrument and acknowledged it as the Clark County Manager, to be the free and voluntary act of such party for the uses and purposes mentioned in this instrument.

Dated: 10-18-16

REBECCA L. TILTON
NOTARY PUBLIC
STATE OF WASHINGTON
COMMISSION EXPIRES
APRIL 26, 2017

Notary Public in and for the State of WA Residing at Vancouver

becco by

My commission expires: 4/24/17



CLARK COUNTY

Superior service that is responsive and cost justified


PUBLIC WORKS
COUNTY SURVEYOR'S OFFICE

EXHIBIT "A" NE 119th STREET – CRP # 333122 CLARK COUNTY PARKS PARCEL SLOPE AND DRAINAGE EASEMENT DESCRIPTION

A parcel of land lying in the northwest quarter of Section 31, Township 3 North, Range 2 East of the Willamette Meridian in Clark County, Washington, being more particularly described as follows:

All that portion of that parcel described in that Statutory Warranty Deed to Clark County, a political subdivision of the State of Washington, recorded October 28, 2010 under Auditor's file no. 4711459, records of Clark County, Washington, listed as Serial No. 199086-002 and 199236-000, lying northerly of a line 55.00 feet southerly of, when measured at right angles to the construction centerline of Northeast 119th Street, as described in Exhibit "B", attached, except that portion of said parcel lying northerly of a line 40.00 feet southerly of, when measured at right angles to said centerline, all in Clark County, Washington.

This description contains 3,955 square feet as calculated by the double meridian distance method.



100-101_E SLOPE-DRAINAGE.doc

WRITTEN BY CAN REVIEWED BY: JMB



WASHINGTON


Superior service that is responsive and cost justified

PUBLIC WORKS COUNTY SURVEYOR'S OFFICE

EXHIBIT "B" CRP # 333122 - N.E. 119th STREET CONSTRUCTION CENTERLINE DESCRIPTION

A strip of land of varying width lying in Sections 30 and 31, Township 3 North, Range 2 East of the Willamette Meridian, the centerline of said strip being more particularly described as follows:

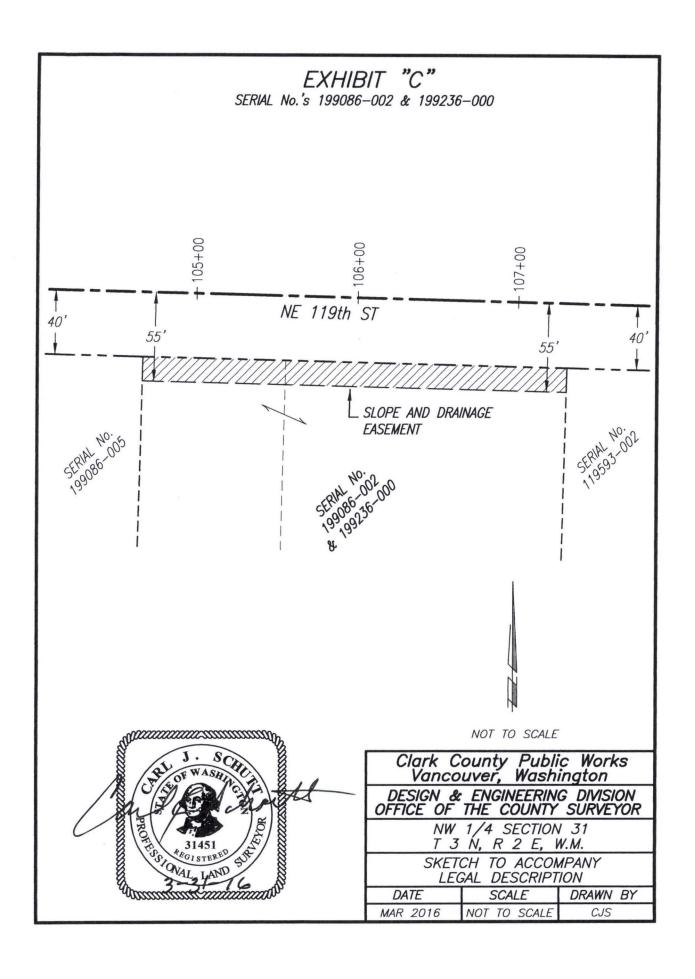
Beginning at a brass cap marking the southwest corner of said Section 30, being designated as Engineers' station 93+21.50; thence South 88°34'02" East 2737.80 feet to a brass cap marking the south quarter corner of Section 30; thence South 88°41'55" East 1348.55 feet; thence along the arc of a 8650.00 foot radius curve left through a central angle of 1°22'47" a distance of 208.30 feet to a point that bears North 88°34'03" West 1096.71 feet from brass cap marking the southeast corner of Section 30, Township 3 North, Range 2 East, Willamette Meridian, and there terminating, all in Clark County, Washington.



333122-CONST CL.doc

REVIEWED BY: 1300 FRANKLIN STREET • P.O. BOX 9810 • VANCOUVER, WASHINGTON 98666-9810 • http://www.clark.wa.gov

(360) 397-6118, EXTENSION 4395 • FAX (360) 759-6046 • TDD (360) 397-6057





CLARK COUNTY

Superior service that is responsive and cost justified

PUBLIC WORKS
COUNTY SURVEYOR'S OFFICE

EXHIBIT "A" NE 119th STREET – CRP # 333122 CLARK COUNTY PARKS PARCEL TEMPORARY CONSTRUCTION EASEMENT DESCRIPTION

A parcel of land lying in the northwest quarter of Section 31, Township 3 North, Range 2 East of the Willamette Meridian in Clark County, Washington, being more particularly described as follows:

All that portion of that parcel described in that Statutory Warranty Deed to Clark County, a political subdivision of the State of Washington, recorded October 28, 2010 under Auditor's file no. 4711459, records of Clark County, Washington, listed as Serial No. 199086-002 and 199236-000, lying northerly of a line 65.00 feet southerly of, when measured at right angles to the construction centerline of Northeast 119th Street, as described in Exhibit "B", attached, between Engineers' stations 105+50.00 and 106+15.00, except all that portion of said parcel lying northerly of a line 55.00 feet southerly of, when measured at right angles to said centerline, all in Clark County, Washington.

This description contains 650 square feet as calculated by the double meridian distance method.



100-101 TCE.doc



CLARK COUNTY


Superior service that is responsive and cost justified

PUBLIC WORKS
COUNTY SURVEYOR'S OFFICE

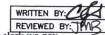
EXHIBIT "B" CRP # 333122 - N.E. 119th STREET CONSTRUCTION CENTERLINE DESCRIPTION

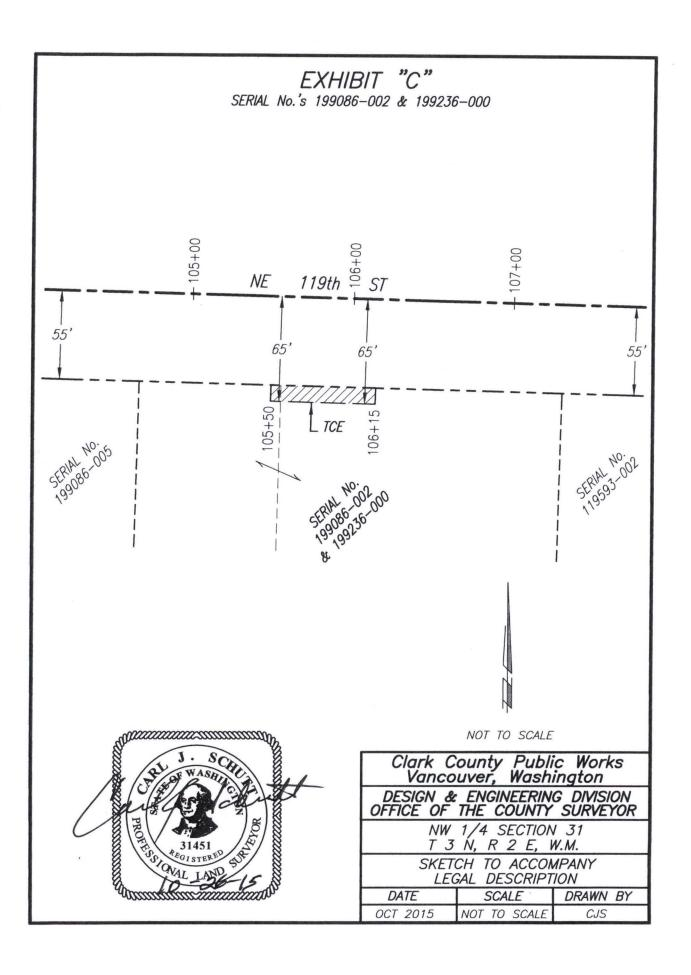
A strip of land of varying width lying in Sections 30 and 31, Township 3 North, Range 2 East of the Willamette Meridian, the centerline of said strip being more particularly described as follows:

Beginning at a brass cap marking the southwest corner of said Section 30, being designated as Engineers' station 93+21.50; thence South 88°34'02" East 2737.80 feet to a brass cap marking the south quarter corner of Section 30; thence South 88°41'55" East 1348.55 feet; thence along the arc of a 8650.00 foot radius curve left through a central angle of 1°22'47" a distance of 208.30 feet to a point that bears North 88°34'03" West 1096.71 feet from brass cap marking the southeast corner of Section 30, Township 3 North, Range 2 East, Willamette Meridian, and there terminating, all in Clark County, Washington.



333122-CONST CL.doc





CLARK COUNTY, WASHINGTON RESOLUTION NO. 2016-10-09

IN THE MATTER OF EXECUTION OF QUIT CLAIM DEED AND MEMORANDUM OF UNDERSTANDING FROM CLARK COUNTY

18 ¹ day of	En 11	of County Councilors	s, Clark County, WA is in regular session this
	WHEREAS, it appears i	n the best interest of 0	Clark County the following is hereby executed:
Document		<u>Data</u>	
Quit Claim Deed	d	FROM:	Clark County, Washington
		TO:	Clark County, Washington
Memorandum c	of Understanding	CONSIDERATION: FROM:	\$18,500 Clark County, Washington
Wemerandame	ronderotanding	TO:	Clark County, Washington
		CONSIDERATION:	\$11,100
	NOW THEREFORE,	IT IS HEREBY RE	SOLVED that the hereinabove mentioned
document(s) be	recorded and filed.		
	IT IS FURTHER RESO	LVED that copies of t	his resolution be filed with the County Auditor,
County Enginee	er, and in the records of th	ne County Councilors.	
		WAS WAS	
	in a	J.	
		2	BOARD OF COUNTY COUNCILORS CLARK COUNTY, WASHINGTON
	J. J. J. J. BAK C.		CLARK COUNTY, WASHINGTON
			if we the
	11/1	1844 min	Marc Boldt, Chair
ATTEST:	1	William Internet	
	19/0		Jeanne E. Stewart, Councilor
Sella	CATITOL		
Clerk of the Boa	artd		Julie Olson, Councilor
			David Madore, Councilor
			David Madole, Councilo
			Tom Mielke, Councilor

